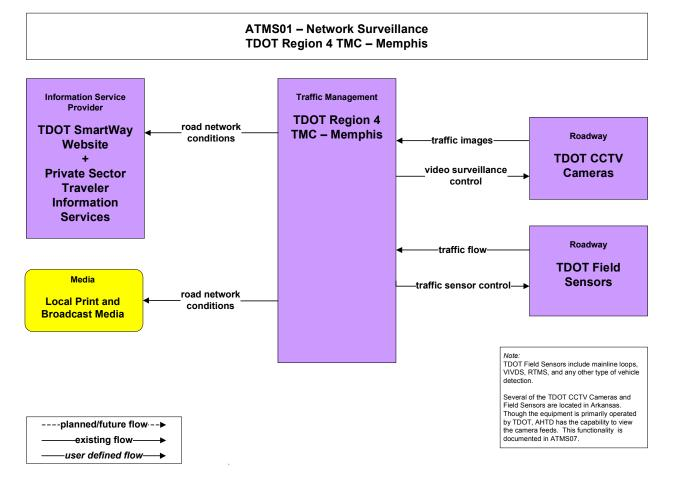
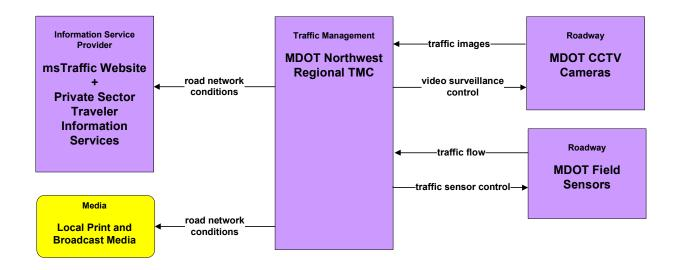
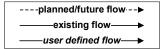
Advanced Traffic Management System



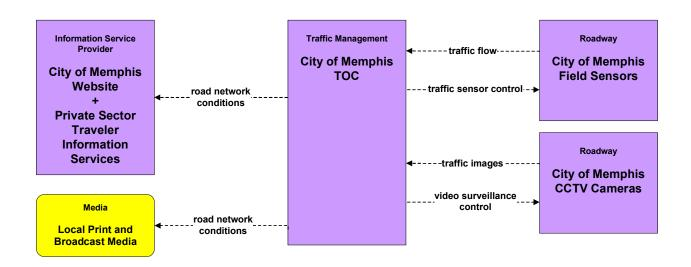
ATMS01 - Network Surveillance **MDOT Northwest Regional TMC**



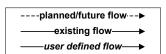
Note: The City of Southaven is co-located with MDOT in the Northwest Regional TMC and therefore shares MDOT ITS devices. The City has no plans to deploy and cameras or sensors of their



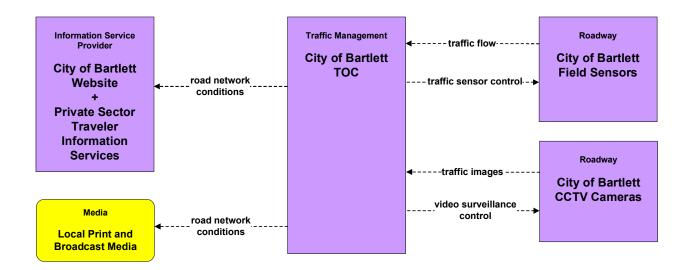
ATMS01 - Network Surveillance **City of Memphis**



City of Memphis Field Sensors include VIVDS and any other type of vehicle detection.



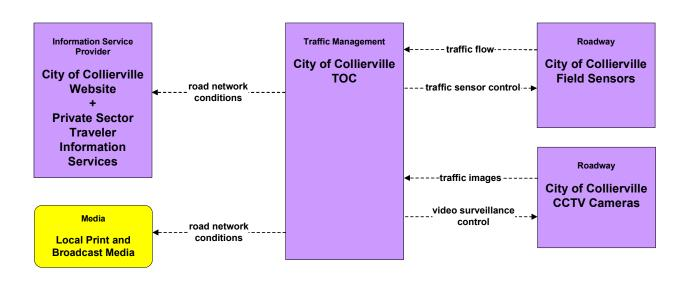
ATMS01 – Network Surveillance City of Bartlett TOC



----planned/future flow--->
----existing flow--->
----user defined flow--->

Note: Field Sensors include VIVDS and any other type of vehicle detection.

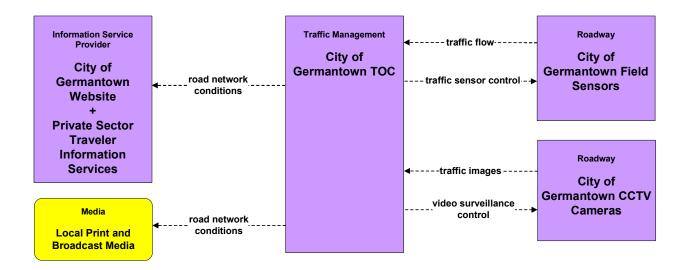
ATMS01 – Network Surveillance City of Collierville TOC



----planned/future flow---►
——existing flow——►
—user defined flow——►

Note: Field Sensors include VIVDS and any other type of vehicle detection.

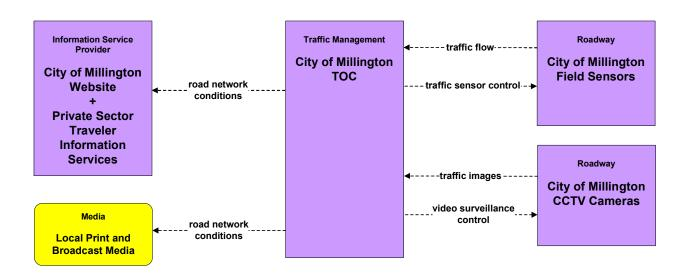
ATMS01 – Network Surveillance City of Germantown TOC



----planned/future flow--->
----existing flow--->
----user defined flow--->

Note: Field Sensors include VIVDS and any other type of vehicle detection.

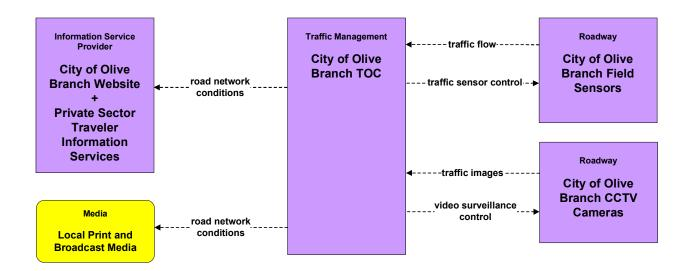
ATMS01 – Network Surveillance City of Millington TOC



----planned/future flow---▶
——existing flow——▶
——user defined flow——▶

Note: Field Sensors include VIVDS and any other type of vehicle detection.

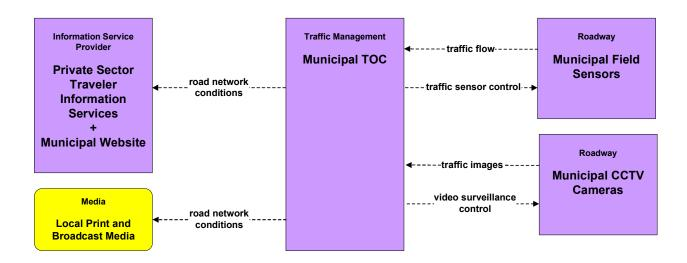
ATMS01 - Network Surveillance City of Olive Branch TOC



----planned/future flow--->
----existing flow--->
----user defined flow--->

Note: Field Sensors include VIVDS and any other type of vehicle detection.

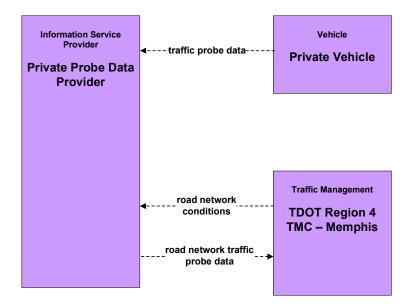
ATMS01 – Network Surveillance Municipal TOC

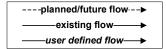


----planned/future flow--->
——existing flow——>
——user defined flow——>

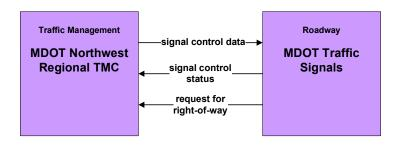
Note: Municipal Field Sensors include VIVDS and any other type of vehicle detection.

ATMS02 – Traffic Probe Surveillance TDOT

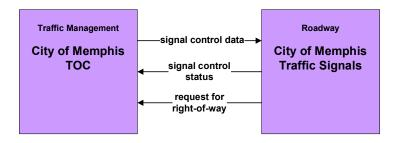




ATMS03 – Surface Street Control MDOT

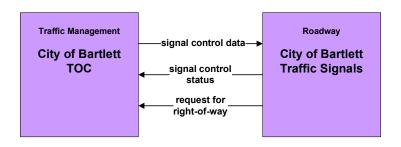


ATMS03 – Surface Street Control City of Memphis

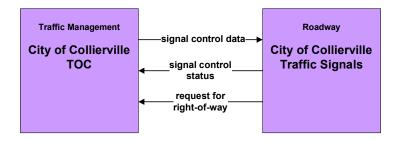


----planned/future flow--->
——existing flow--->
——user defined flow--->

ATMS03 – Surface Street Control City of Bartlett

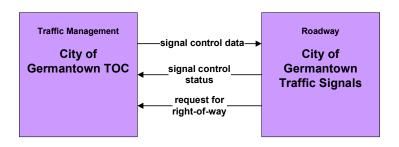


ATMS03 – Surface Street Control City of Collierville

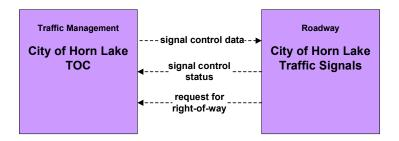


----planned/future flow--->
----existing flow--->
----user defined flow--->

ATMS03 – Surface Street Control City of Germantown

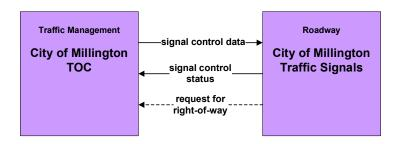


ATMS03 – Surface Street Control City of Horn Lake

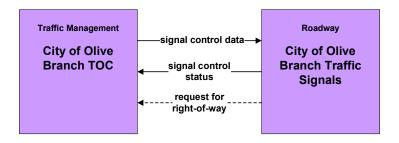


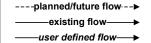
----planned/future flow--->
----existing flow--->
----user defined flow--->

ATMS03 – Surface Street Control City of Millington

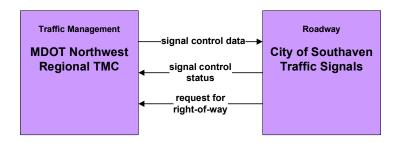


ATMS03 - Surface Street Control **City of Olive Branch**

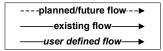




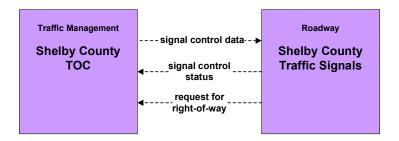
ATMS03 - Surface Street Control City of Southaven

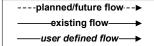


Note: The City of Southaven is co-located with and controls their traffic signals from the MDOT Northwest Regional TMC.

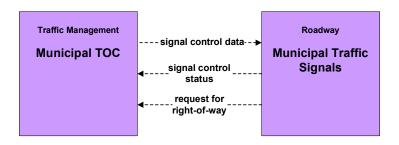


ATMS03 – Surface Street Control Shelby County

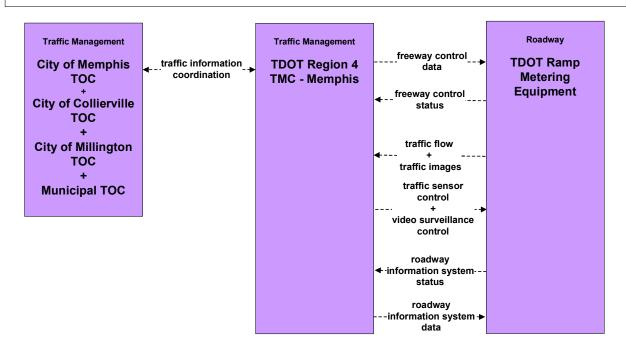




ATMS03 – Surface Street Control Municipal

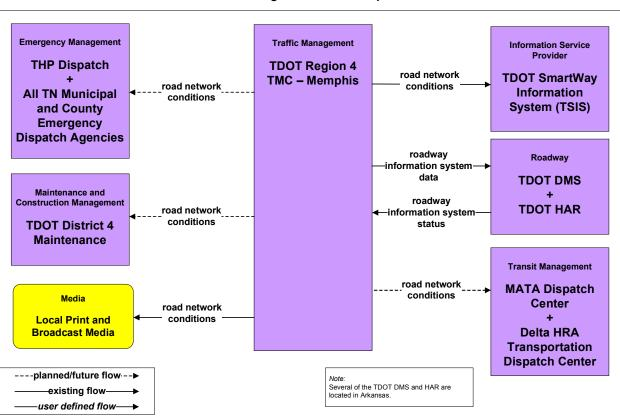


ATMS04 – Freeway Control TDOT Region 4 TMC – Memphis

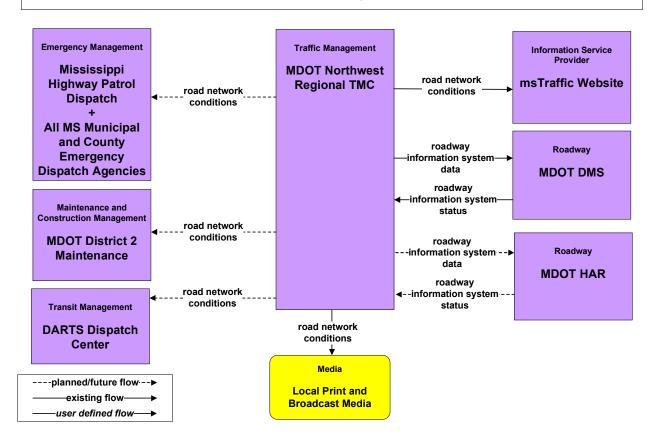


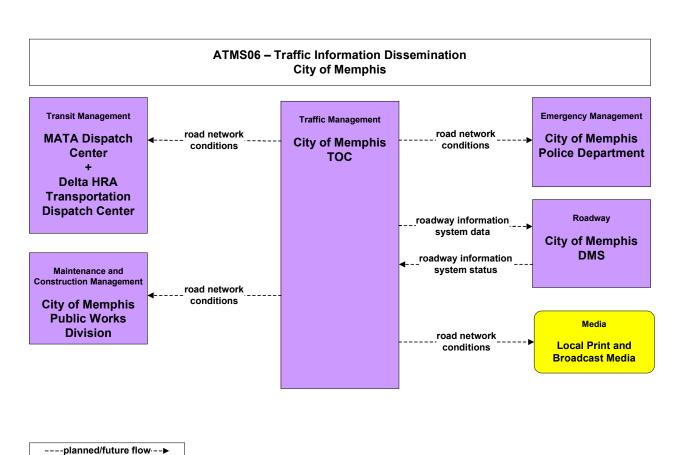
----planned/future flow--->
——existing flow——>
——user defined flow——>

ATMS06 – Traffic Information Dissemination TDOT Region 4 TMC – Memphis



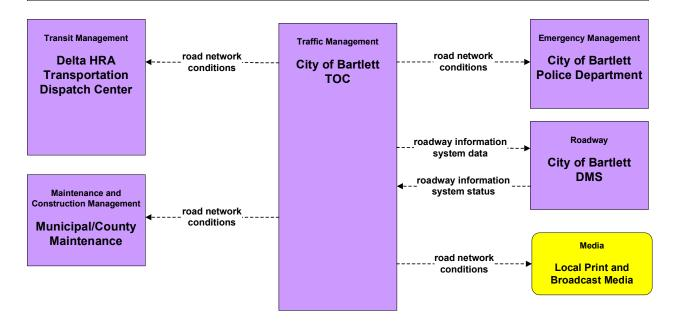
ATMS06 – Traffic Information Dissemination MDOT Northwest Regional TMC

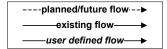




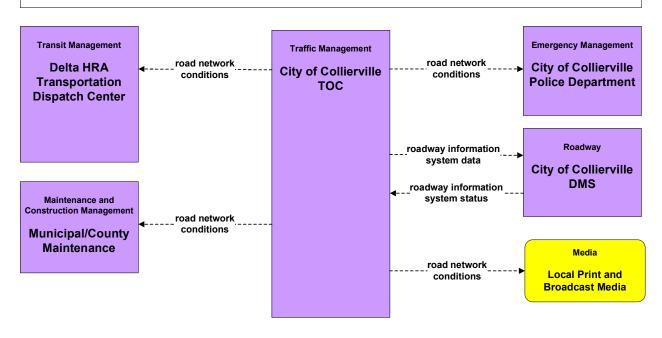
existing flow-user defined flow-

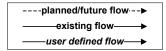
ATMS06 – Traffic Information Dissemination City of Bartlett



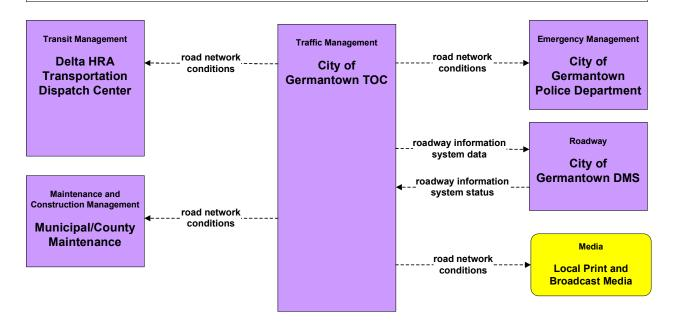


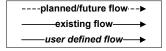
ATMS06 – Traffic Information Dissemination City of Collierville



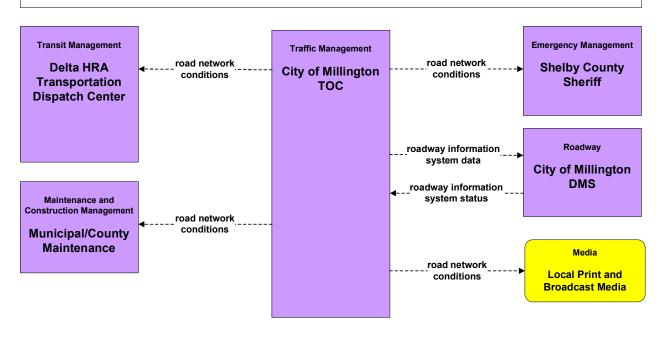



ATMS06 – Traffic Information Dissemination City of Germantown



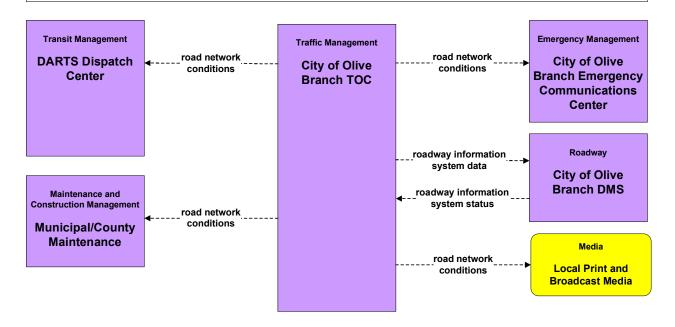


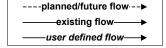
ATMS06 – Traffic Information Dissemination City of Millington



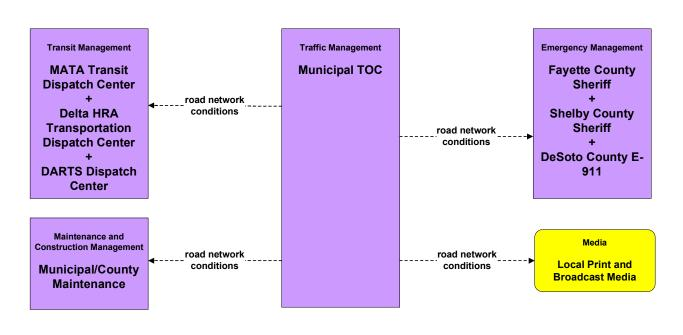


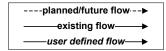
ATMS06 – Traffic Information Dissemination City of Olive Branch



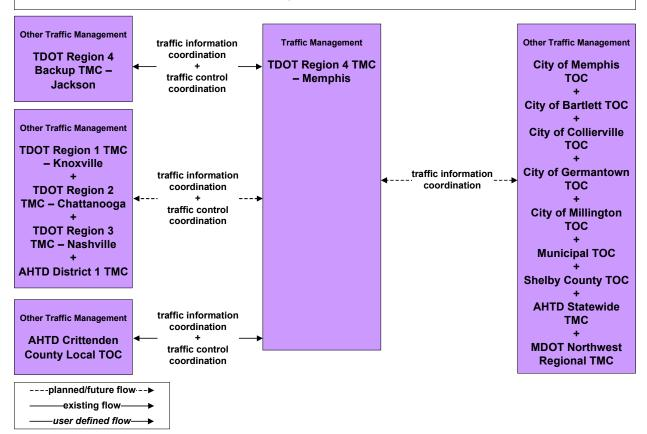


ATMS06 – Traffic Information Dissemination Municipal

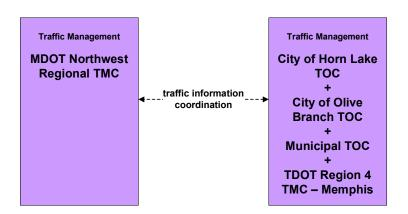




ATMS07 - Regional Traffic Management TDOT Region 4 TMC - Memphis



ATMS07 – Regional Traffic Management MDOT Northwest Regional TMC

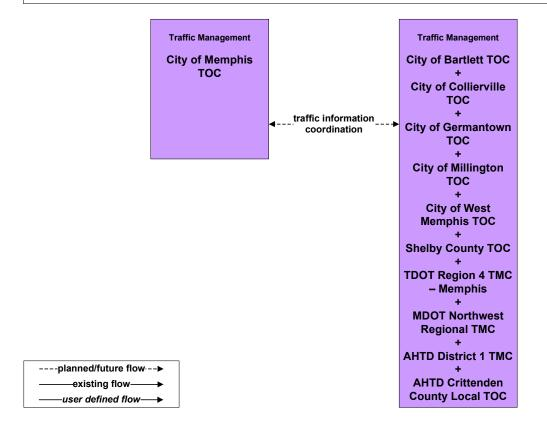


Note:

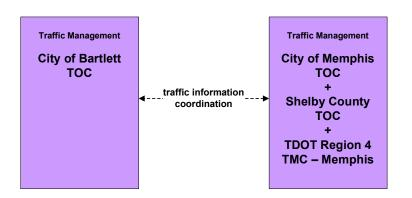
The City of Southaven is co-located with MDOT at the Northwest Regional TMC

----planned/future flow---▶
-----existing flow----->
----user defined flow---->

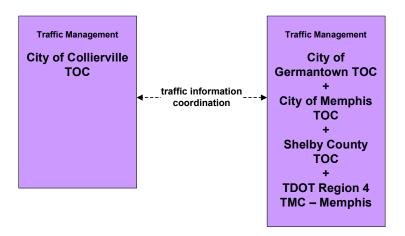
ATMS07 - Regional Traffic Management City of Memphis



ATMS07 – Regional Traffic Management City of Bartlett

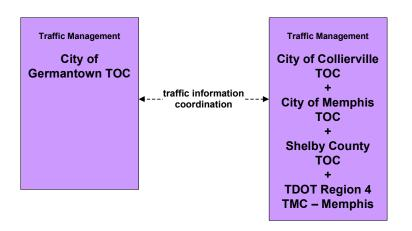


ATMS07 - Regional Traffic Management City of Collierville



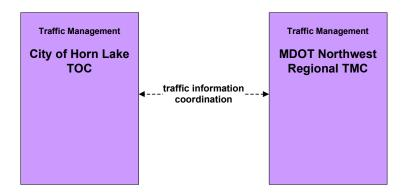
----planned/future flow--->
----existing flow--->
----user defined flow--->

ATMS07 – Regional Traffic Management City of Germantown



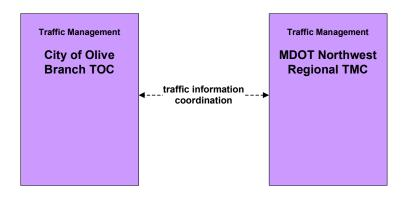
----planned/future flow--->
----existing flow---->
----user defined flow--->

ATMS07 - Regional Traffic Management City of Horn Lake



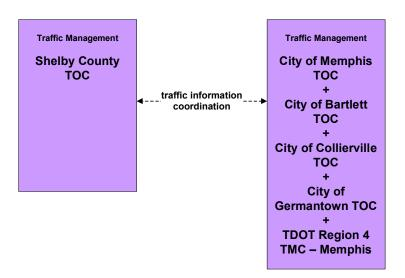
----planned/future flow--->
——existing flow--->
——user defined flow--->

ATMS07 – Regional Traffic Management City of Olive Branch



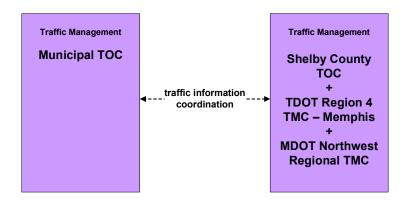
----planned/future flow--->
----existing flow---->
----user defined flow--->

ATMS07 - Regional Traffic Management Shelby County



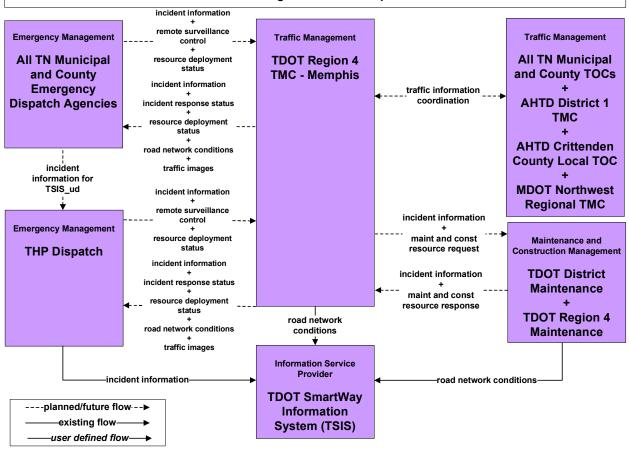
----planned/future flow--->
----existing flow--->
----user defined flow--->

ATMS07 – Regional Traffic Management Municipal

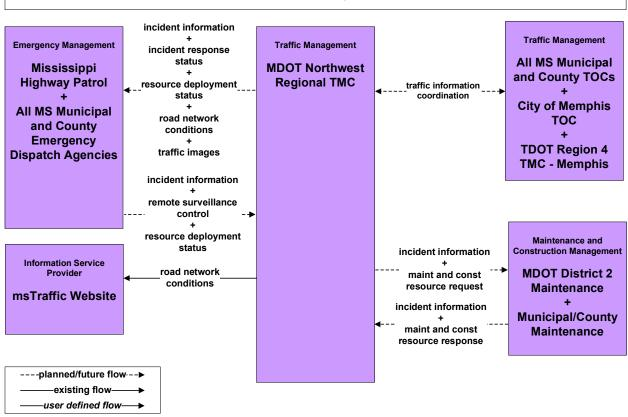


----planned/future flow--->
——existing flow——>
——user defined flow——>

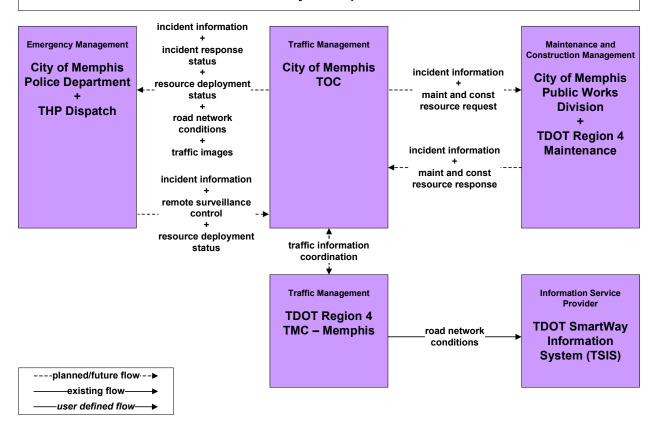
ATMS08 - Traffic Incident Management System TDOT Region 4 TMC - Memphis

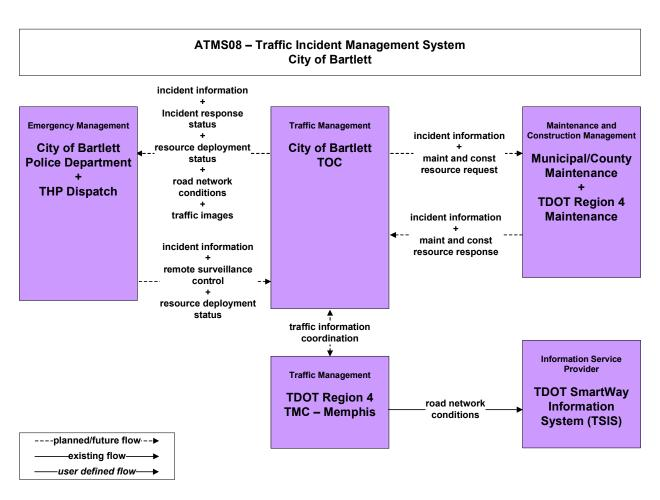




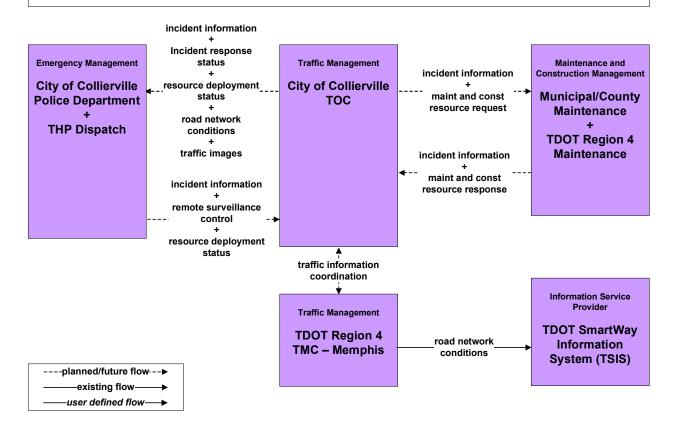


ATMS08 – Traffic Incident Management System City of Memphis

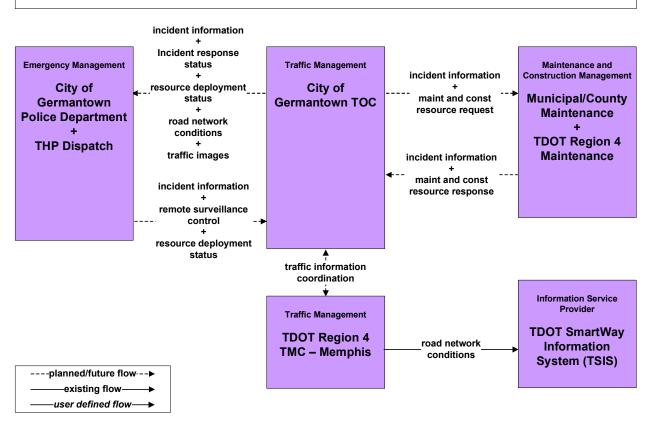




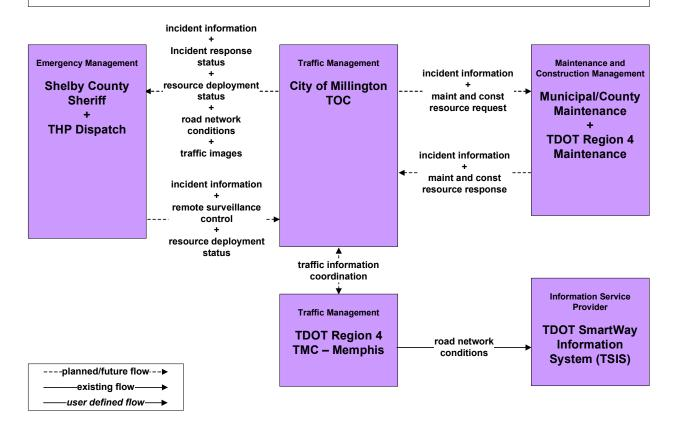
ATMS08 – Traffic Incident Management System City of Collierville

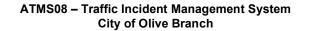


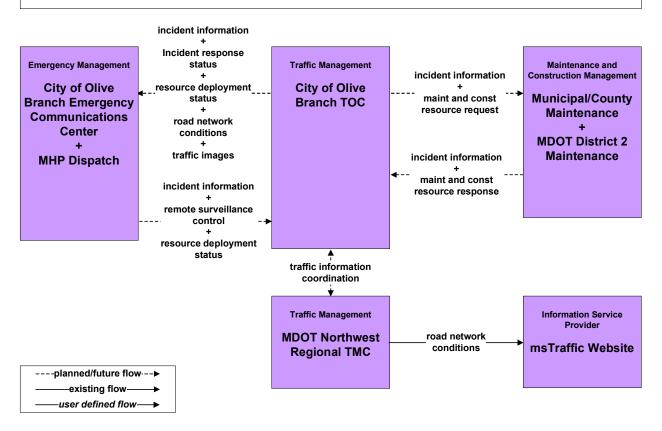




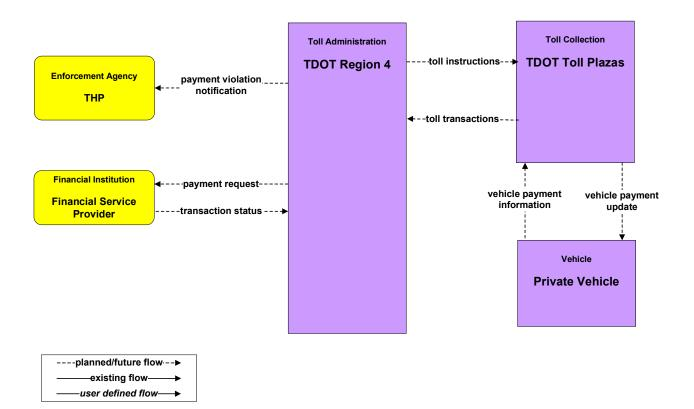
ATMS08 – Traffic Incident Management System City of Millington



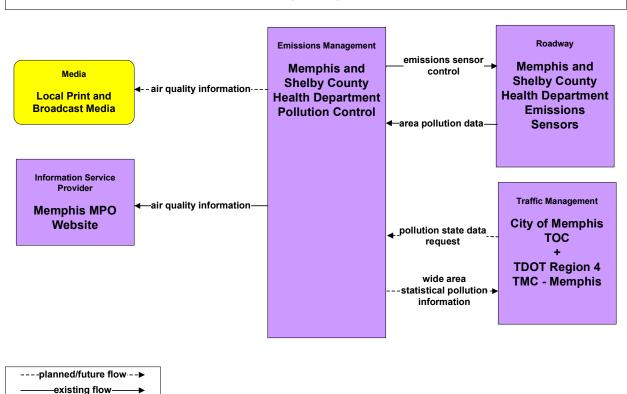




ATMS10 – Electronic Toll Collection TDOT Region 4



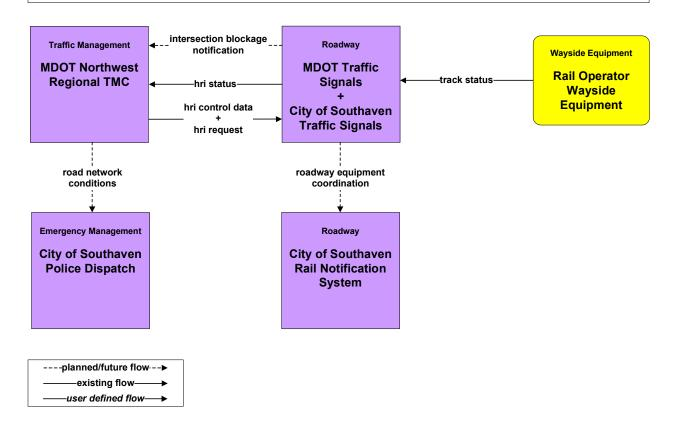
ATMS11 – Emissions Monitoring and Management Memphis and Shelby County Health Department

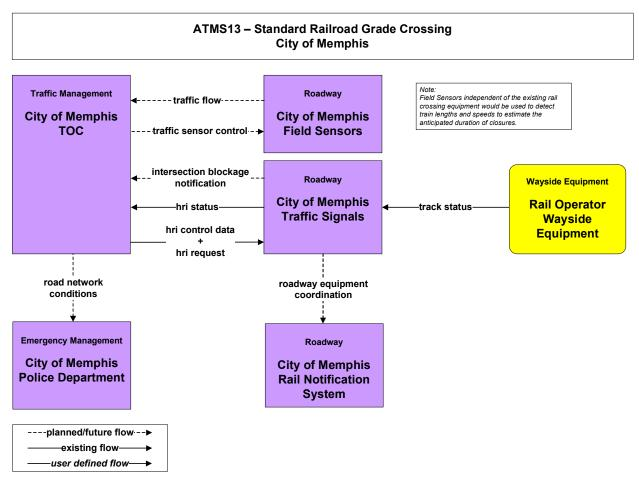


26

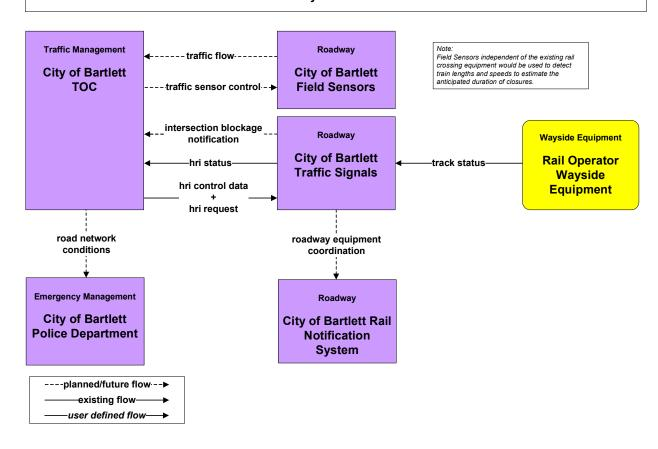
user defined flow-

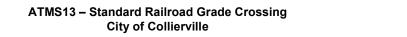
ATMS13 – Standard Railroad Grade Crossing MDOT and City of Southaven

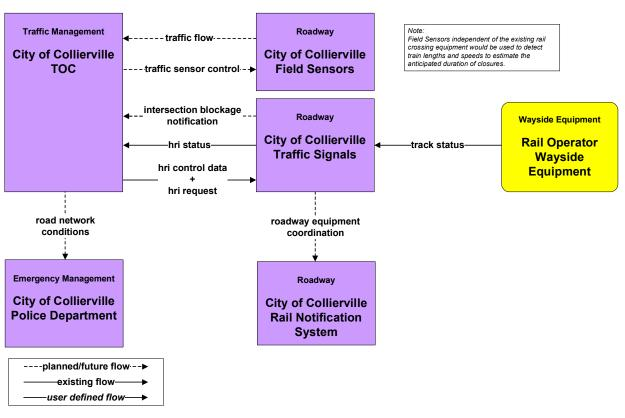




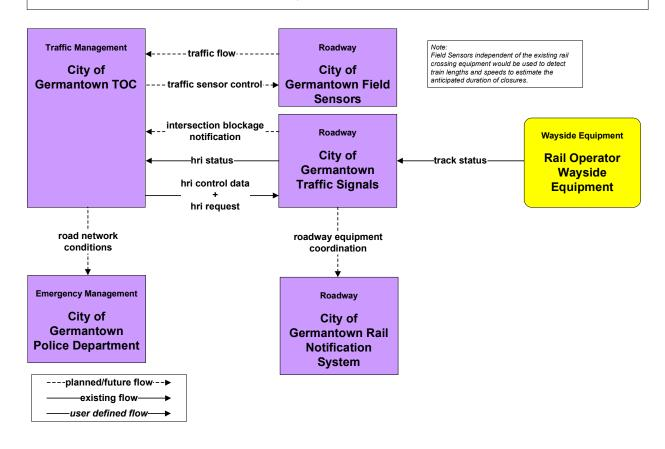
ATMS13 – Standard Railroad Grade Crossing City of Bartlett

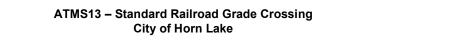


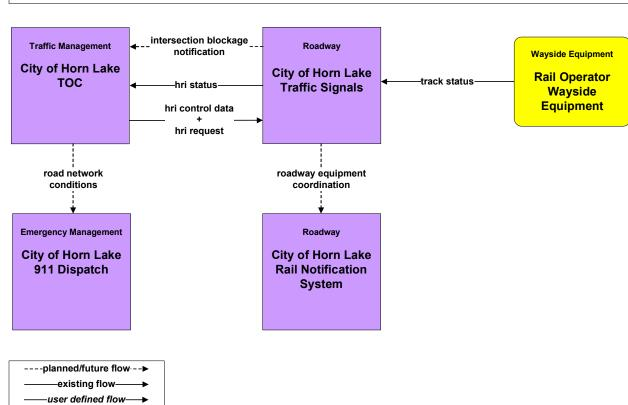




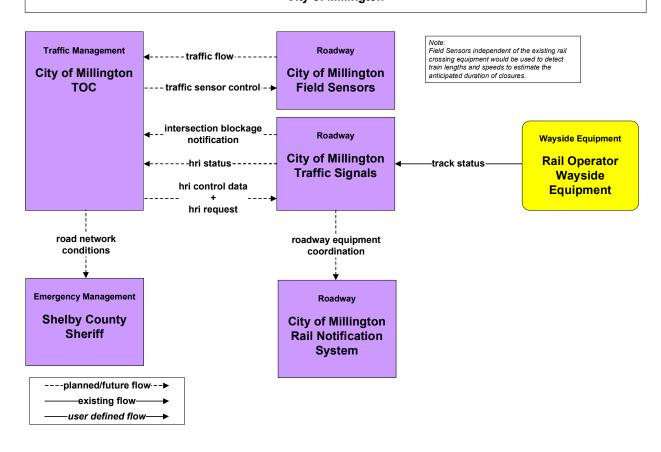
ATMS13 – Standard Railroad Grade Crossing City of Germantown



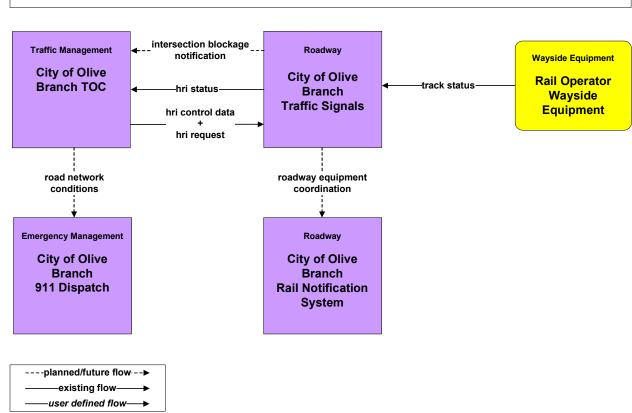




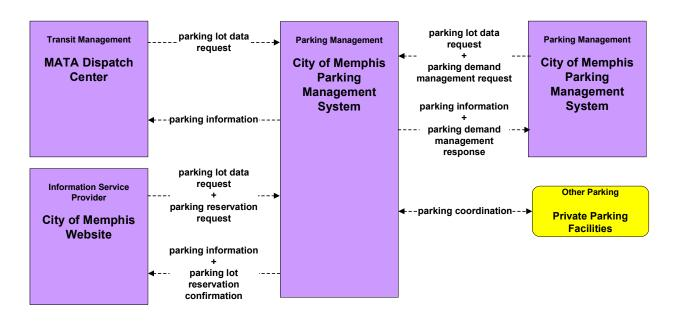
ATMS13 – Standard Railroad Grade Crossing City of Millington

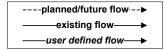




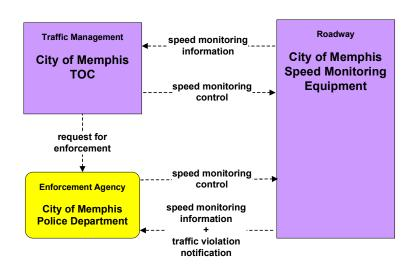


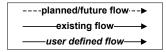
ATMS17 – Regional Parking Management City of Memphis



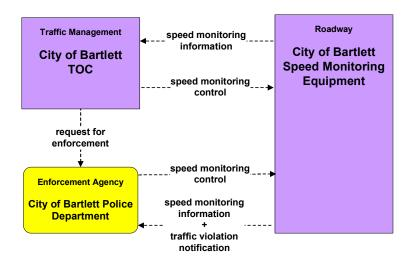


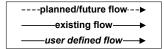
ATMS19 – Speed Monitoring City of Memphis



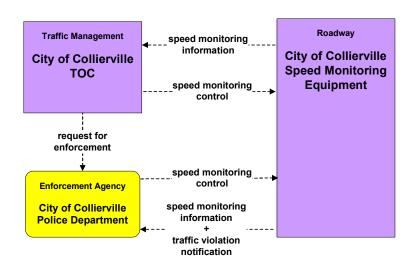


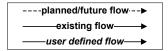
ATMS19 – Speed Monitoring City of Bartlett



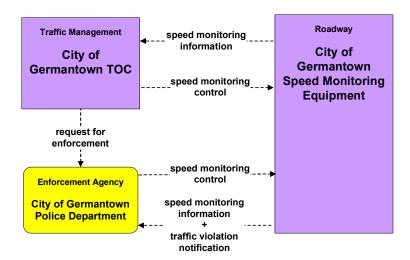


ATMS19 – Speed Monitoring City of Collierville



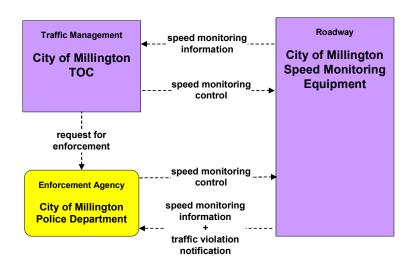


ATMS19 – Speed Monitoring City of Germantown



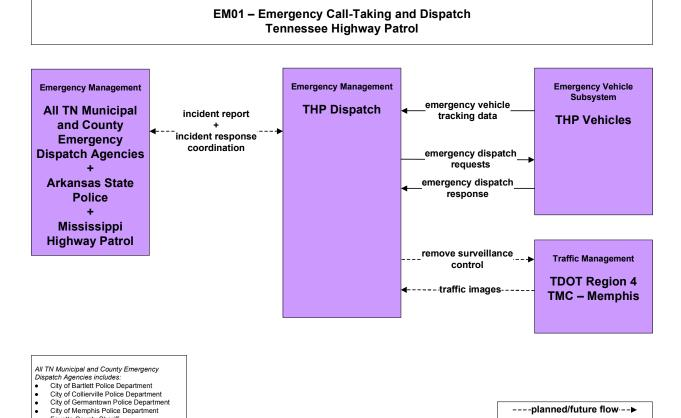
----planned/future flow--->
existing flow--->
user defined flow--->

ATMS19 – Speed Monitoring City of Millington



----planned/future flow--->
——existing flow——>
——user defined flow——>

Emergency Management

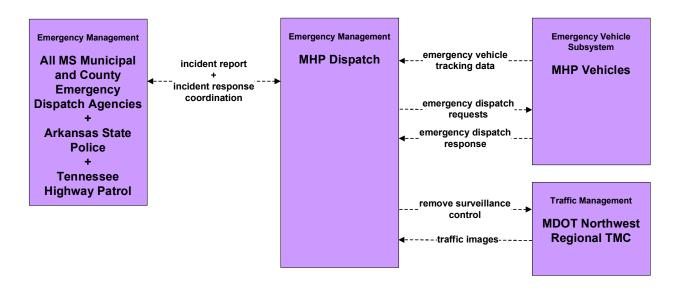


Fayette County Sheriff Shelby County Sheriff Municipal Public Safety Dispatch

----planned/future flow---▶

existing flowuser defined flow-

EM01 - Emergency Call-Taking and Dispatch Mississippi Highway Patrol



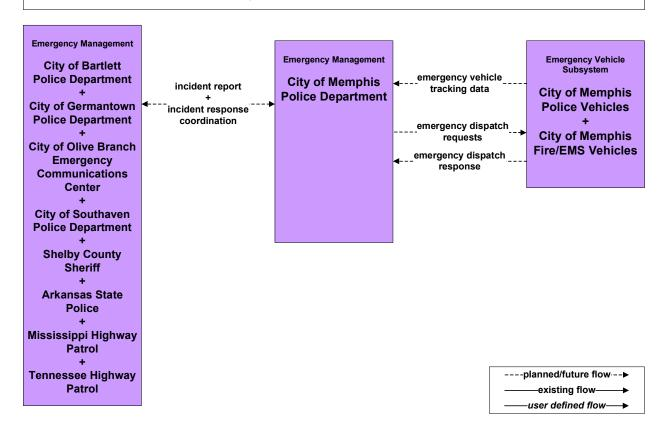
All MS Municipal and County Emergency All Ms Municipal and County Emergency
Dispatch Agencies includes:
City of Horn Lake 911 Dispatch
City of Olive Branch Emergency
Communications Center
City of Southaven Police Department

- De Soto County E-911 Municipal Public Safety Dispatch

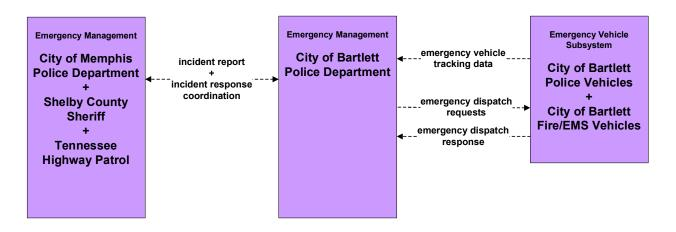
----planned/future flow---▶ existing flow

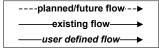
user defined flow-

EM01 – Emergency Call-Taking and Dispatch City of Memphis Police Department

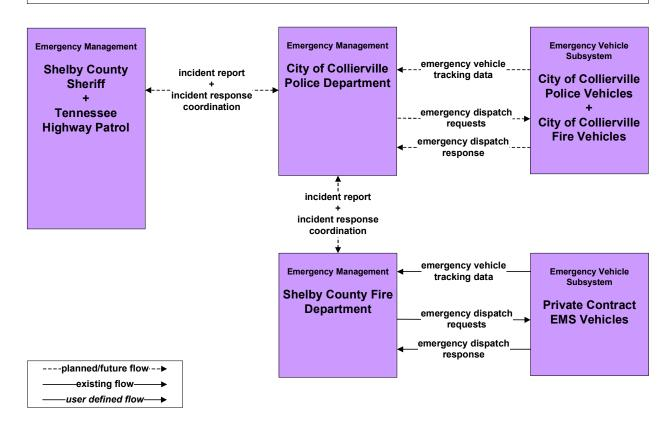


EM01 – Emergency Call-Taking and Dispatch City of Bartlett Police Department

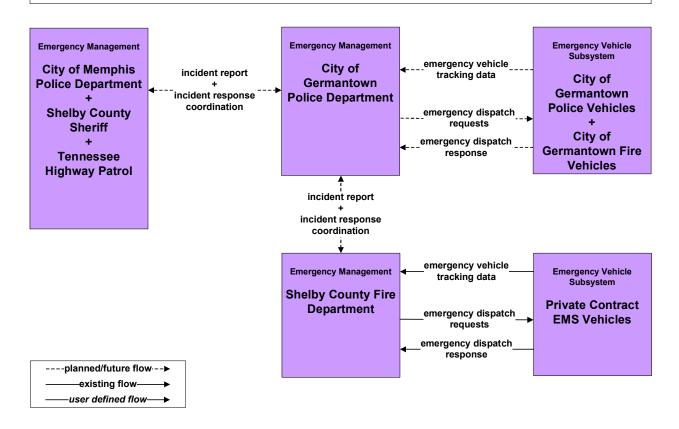


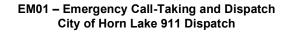


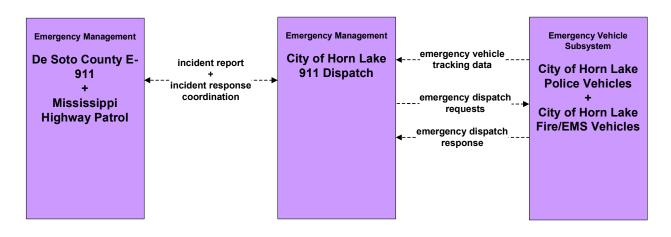
EM01 – Emergency Call-Taking and Dispatch City of Collierville Police Department




EM01 – Emergency Call-Taking and Dispatch City of Germantown Police Department

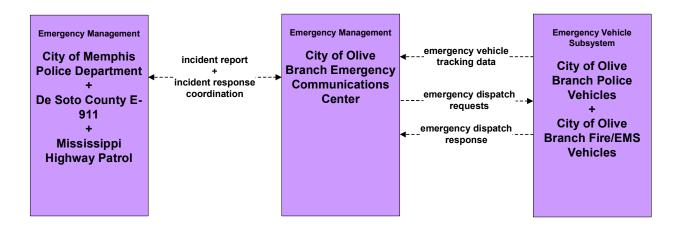


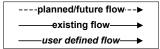




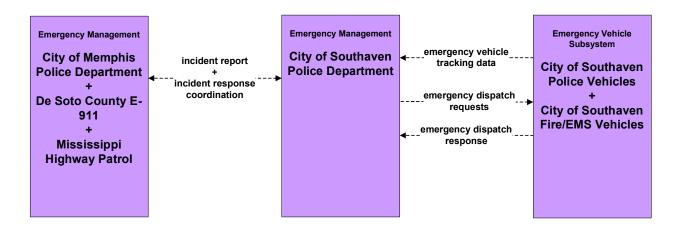



EM01 – Emergency Call-Taking and Dispatch City of Olive Branch Emergency Communications Center



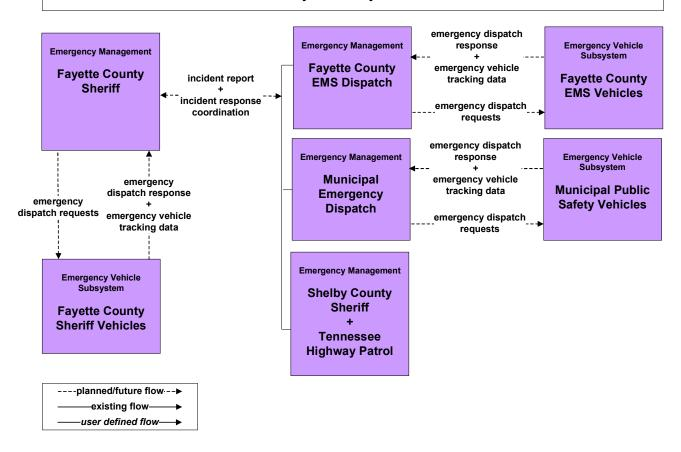


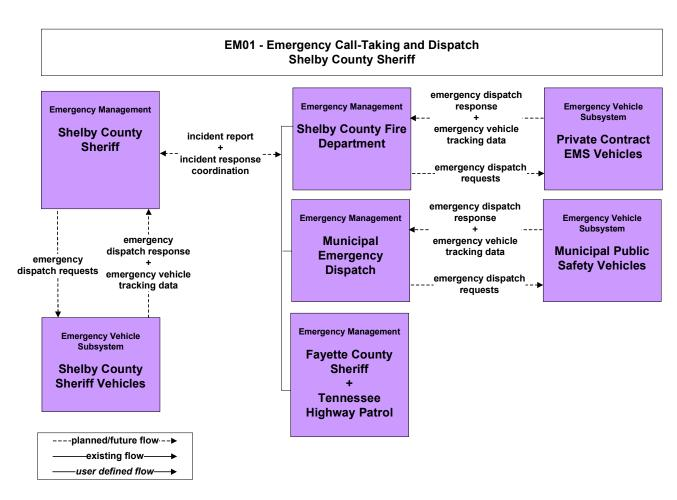
EM01 – Emergency Call-Taking and Dispatch City of Southaven Police Department



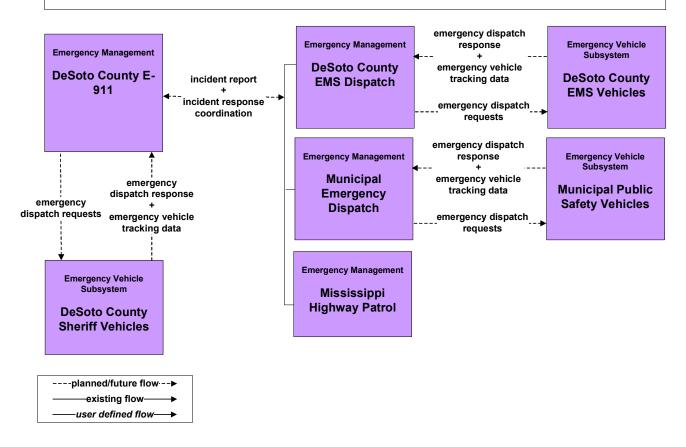


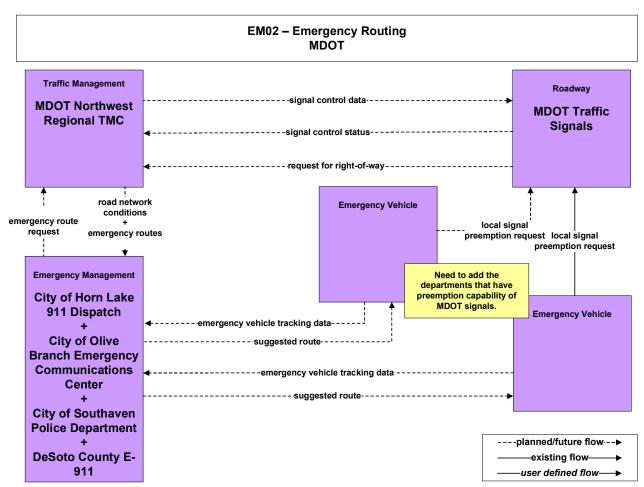
EM01 - Emergency Call-Taking and Dispatch Fayette County Sheriff



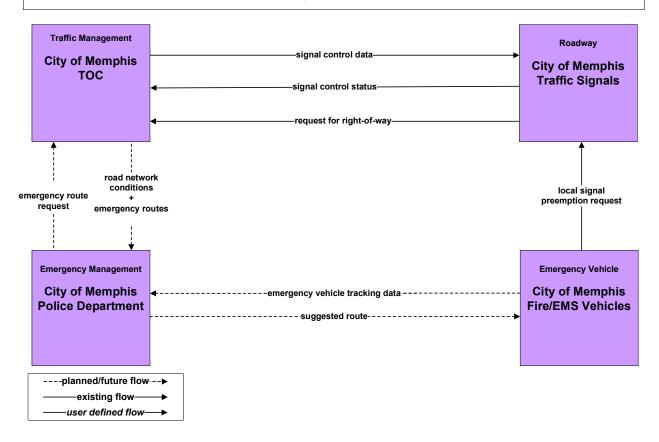


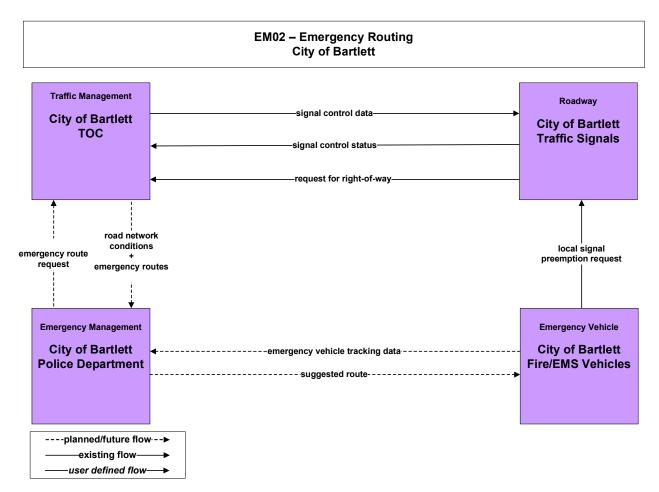
EM01 - Emergency Call-Taking and Dispatch DeSoto County E-911



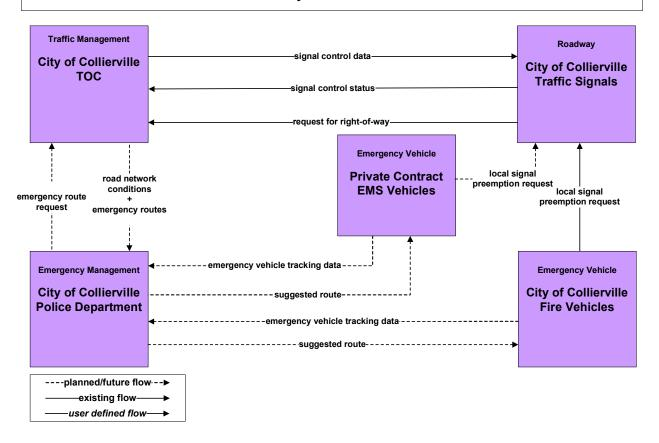


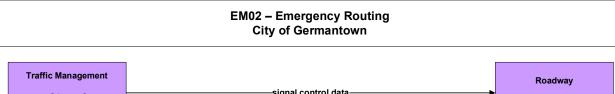
EM02 – Emergency Routing City of Memphis

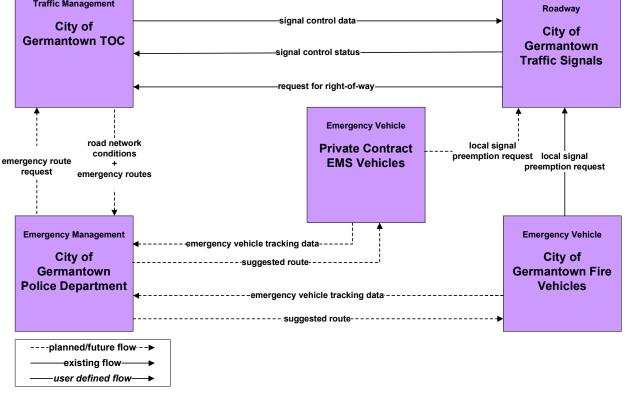




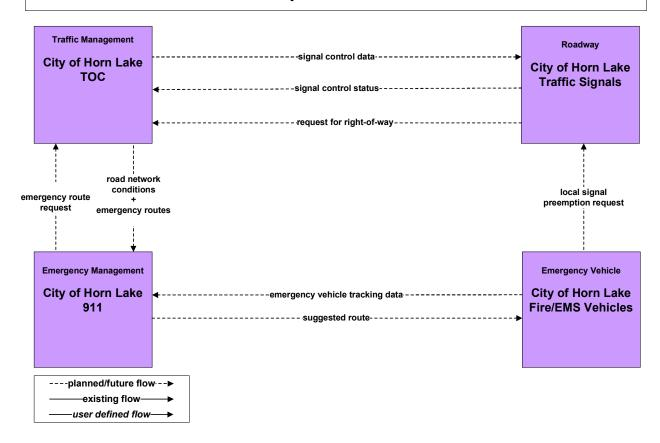
EM02 – Emergency Routing City of Collierville



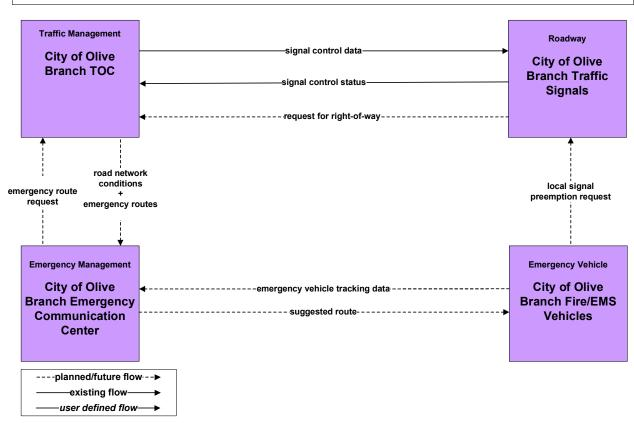




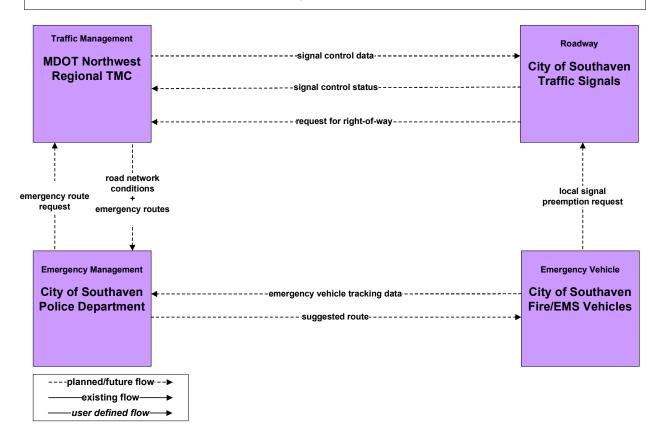
EM02 – Emergency Routing City of Horn Lake 911

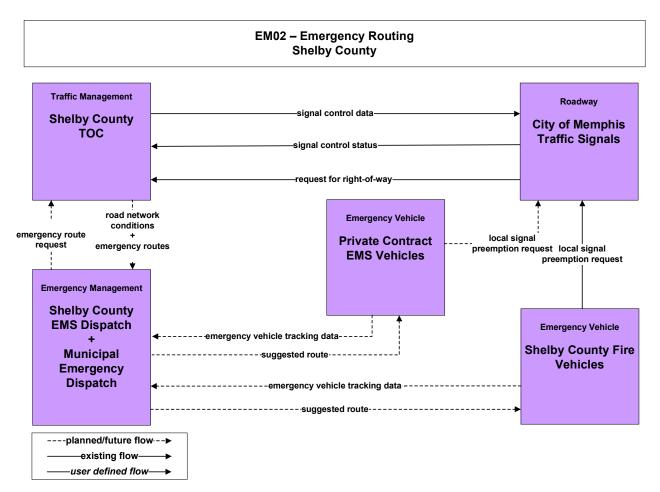




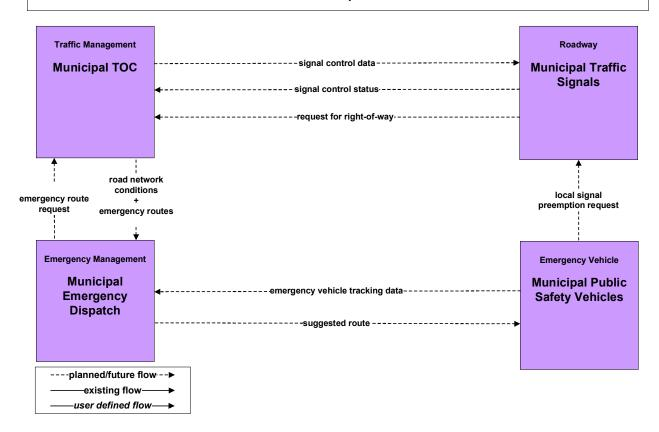


EM02 – Emergency Routing City of Southaven

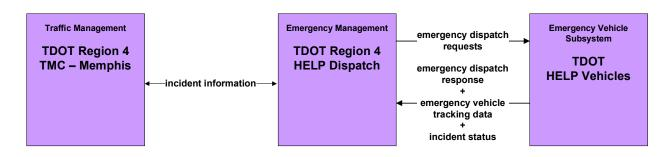


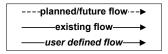


EM02 – Emergency Routing Municipal



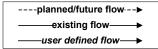




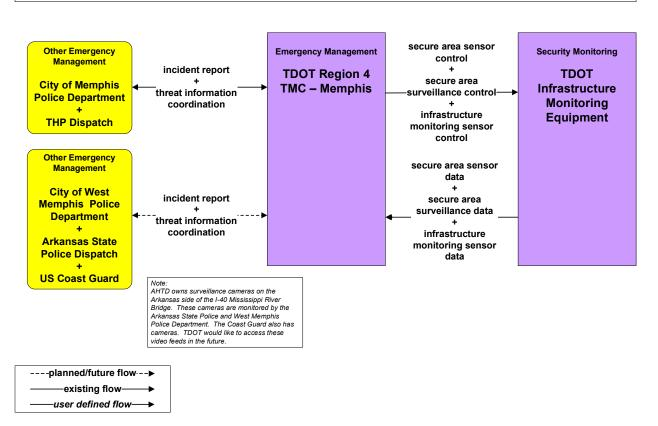


EM04 – Roadway Service Patrols City of Memphis Arterial Emergency Response Team

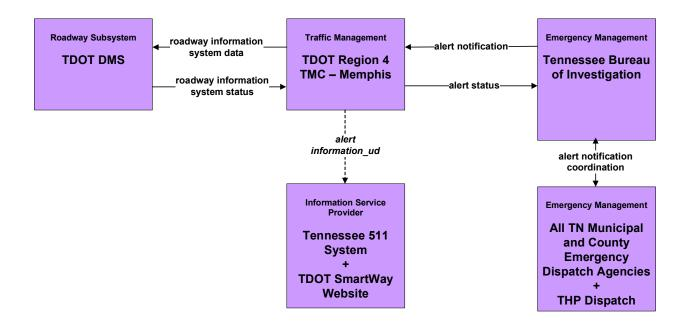


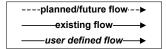


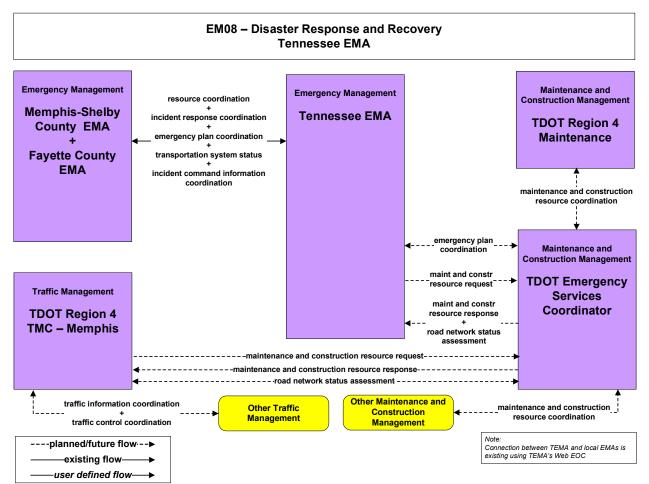
EM05 – Transportation Infrastructure Protection TDOT



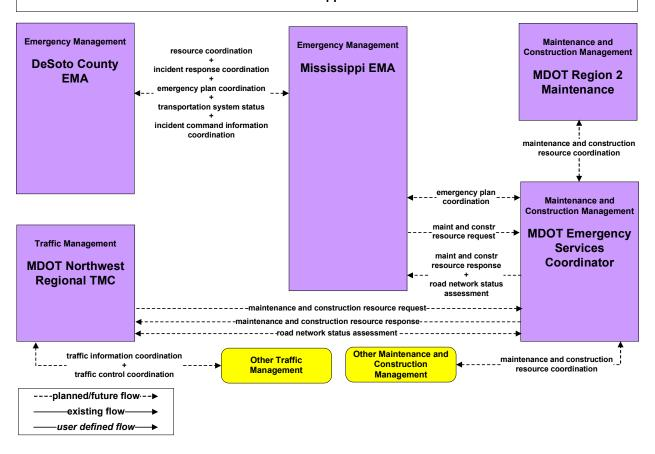
EM06 – Wide-Area Alert Tennessee AMBER Alert

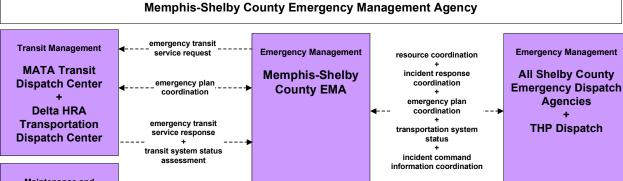






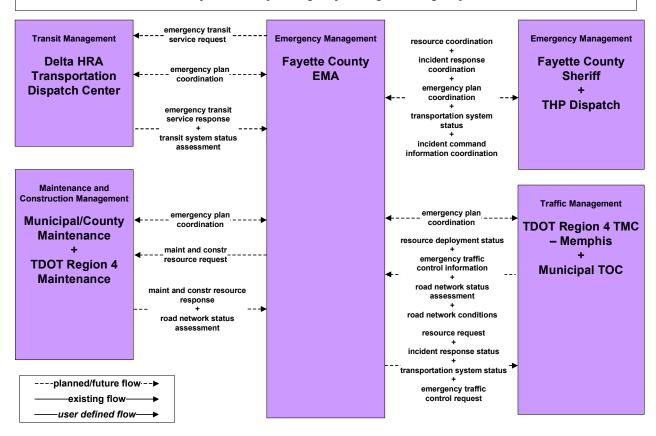
EM08 – Disaster Response and Recovery Mississippi EMA

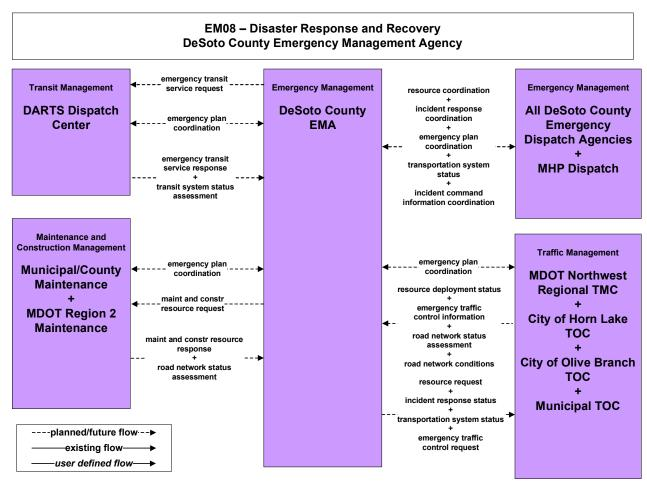




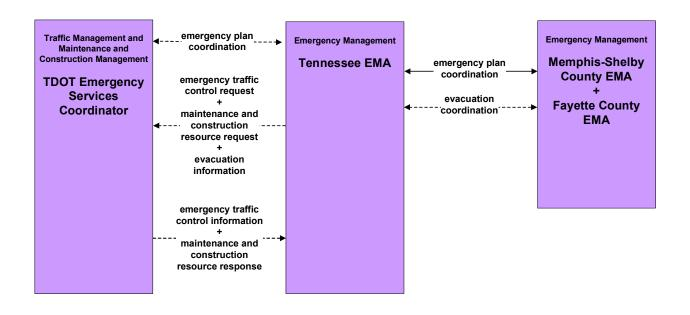
EM08 - Disaster Response and Recovery

EM08 – Disaster Response and Recovery Fayette County Emergency Management Agency





EM09 – Evacuation and Reentry Management Tennessee EMA

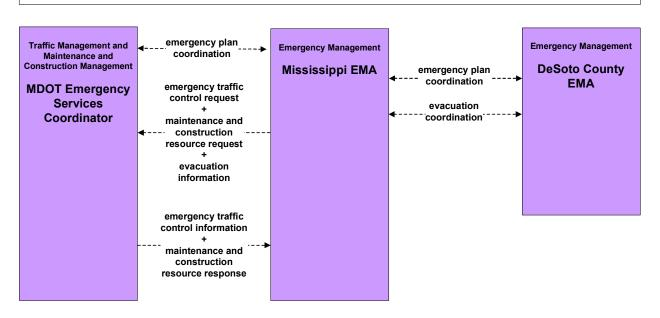


Note:

Connection between TEMA and local EMAs is existing using TEMA's Web EOC

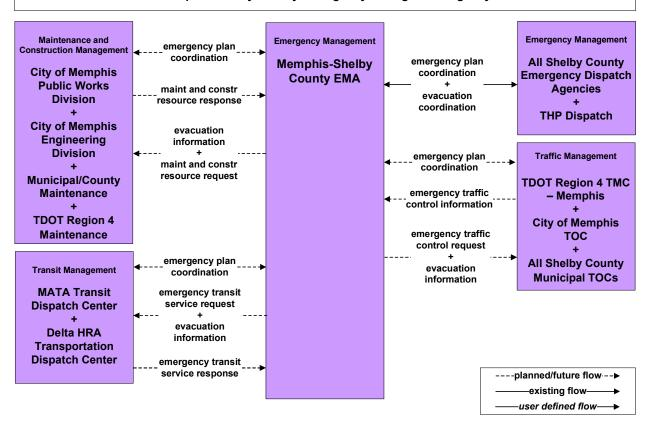
----planned/future flow--->
-----existing flow--->
----user defined flow--->

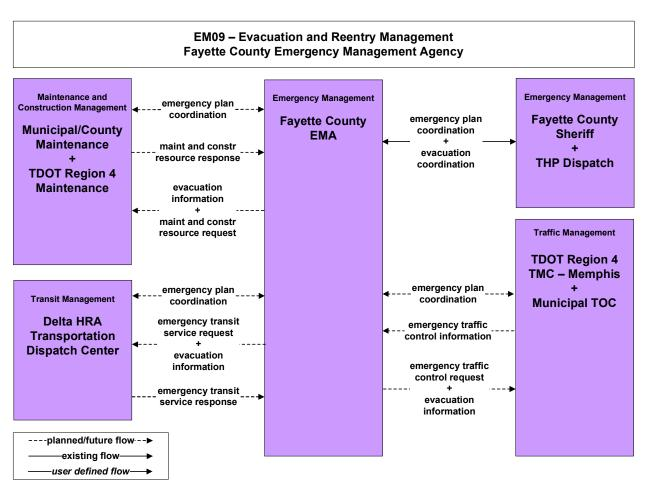
EM09 – Evacuation and Reentry Management Mississippi EMA



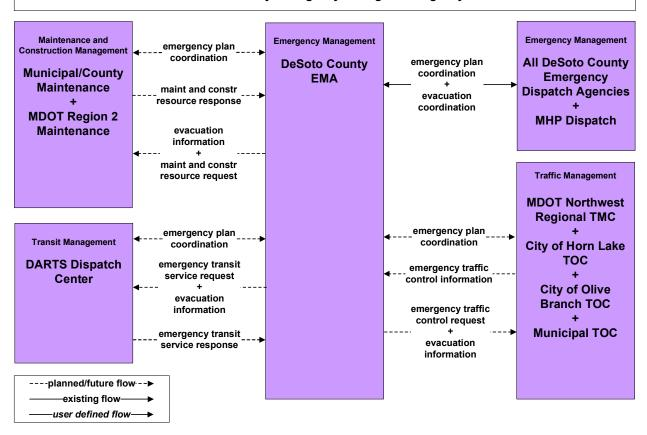
----planned/future flow---▶
——existing flow——▶
——user defined flow——▶

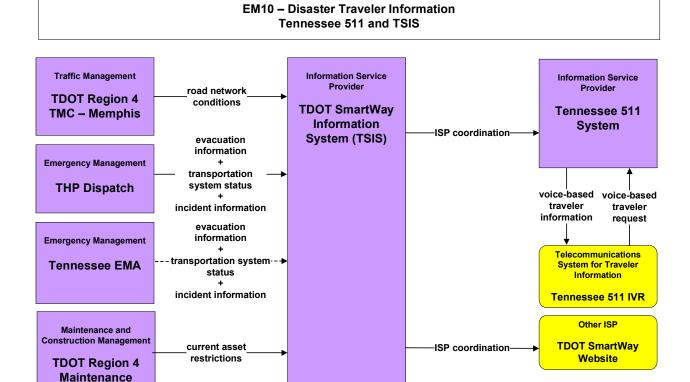
EM09 – Evacuation and Reentry Management Memphis-Shelby County Emergency Management Agency





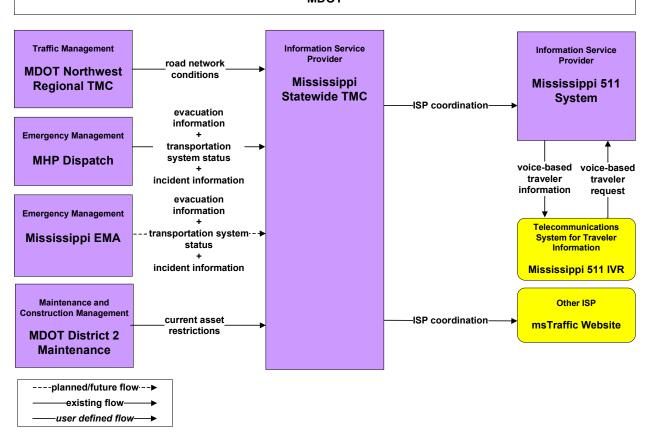
EM09 – Evacuation and Reentry Management DeSoto County Emergency Management Agency





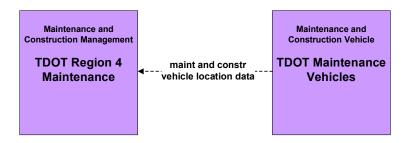
----planned/future flow -->
----existing flow--->
----user defined flow--->

EM10 – Disaster Traveler Information MDOT



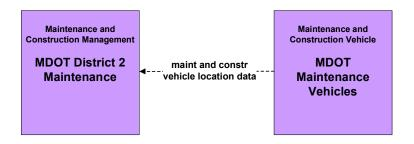
Maintenance and Construction Management

MC01 – Maintenance and Construction Vehicle and Equipment Tracking TDOT Region 4 Maintenance



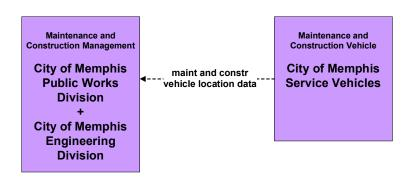


MC01 – Maintenance and Construction Vehicle and Equipment Tracking MDOT Region 2 Maintenance



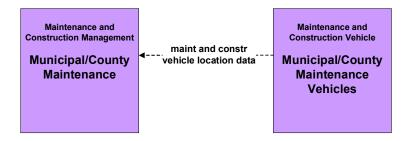
----planned/future flow--->
existing flow--->
user defined flow--->

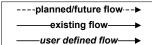
MC01 – Maintenance and Construction Vehicle and Equipment Tracking City of Memphis



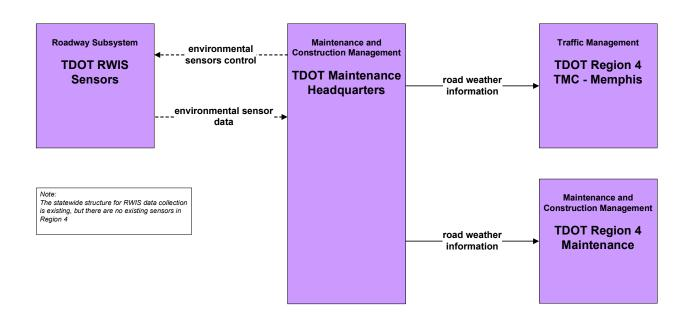
----planned/future flow---▶
——existing flow——▶
——user defined flow——▶

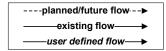
MC01 - Maintenance and Construction Vehicle and Equipment Tracking Municipal/County



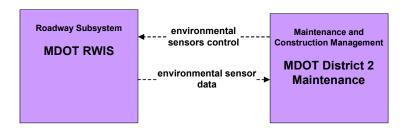


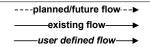
MC03 – Road Weather Data Collection TDOT RWIS



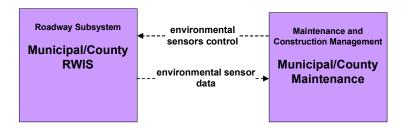


MC03 – Road Weather Data Collection MDOT

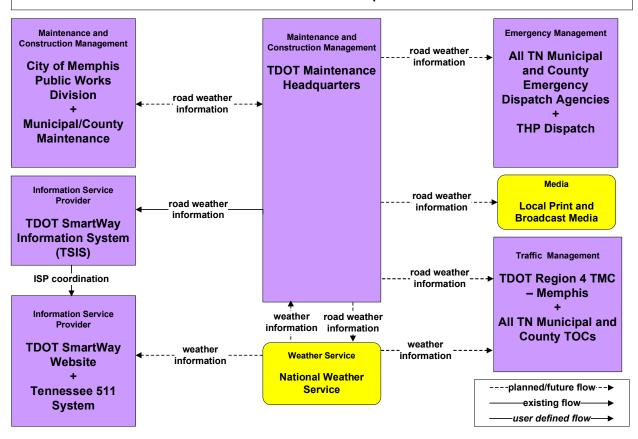




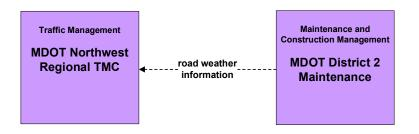
MC03 – Road Weather Data Collection Municipal/County

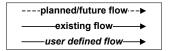


MC04 – Weather Information Processing and Distribution TDOT Maintenance Headquarters



MC04 – Weather Information Processing and Distribution MDOT



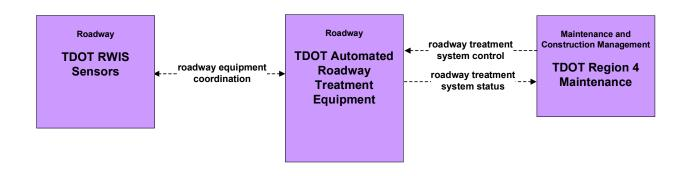


MC04 – Weather Information Processing and Distribution Municipal



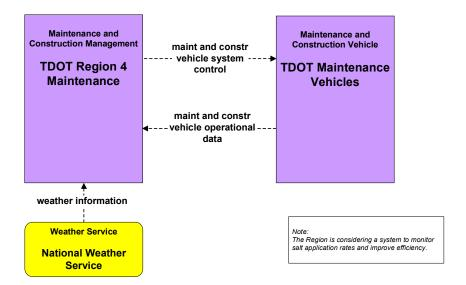
----planned/future flow--->
----existing flow--->
----user defined flow--->

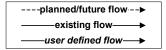
MC05 – Roadway Automated Treatment TDOT Region 4 Maintenance

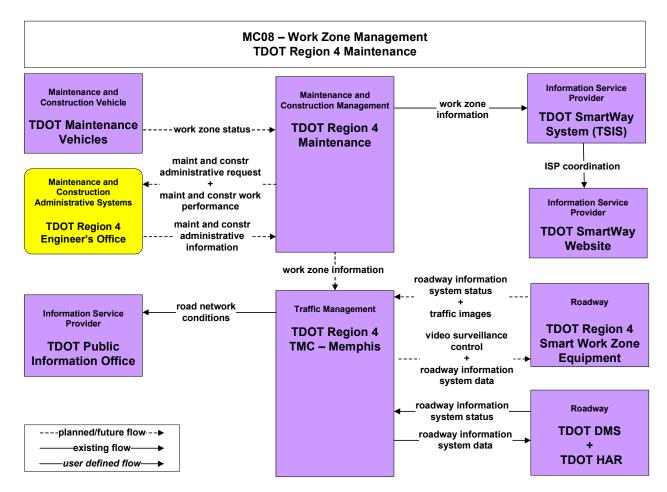


----planned/future flow--->
----existing flow--->
----user defined flow--->

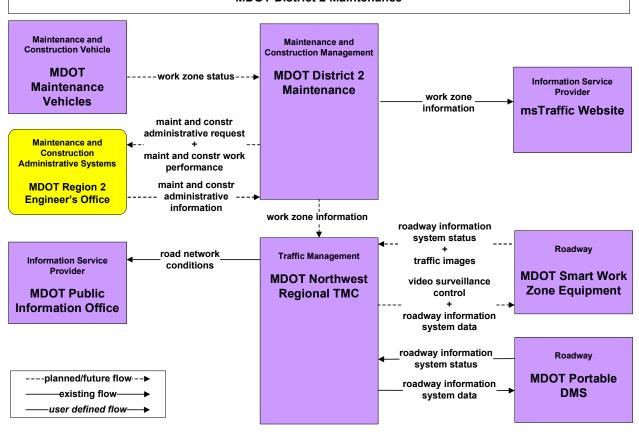
MC06 – Winter Maintenance TDOT Region 4 Maintenance

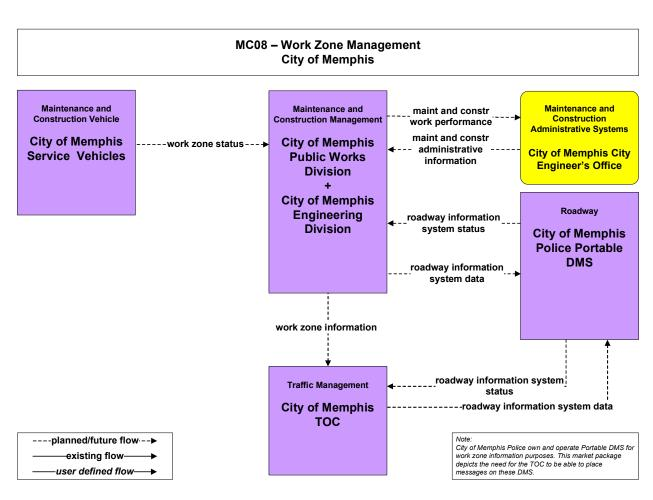




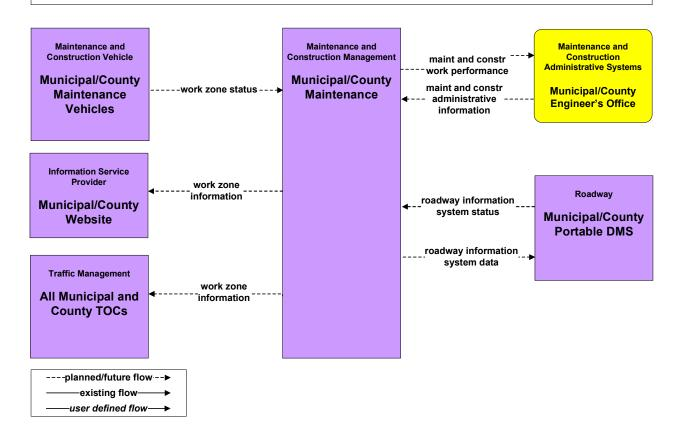


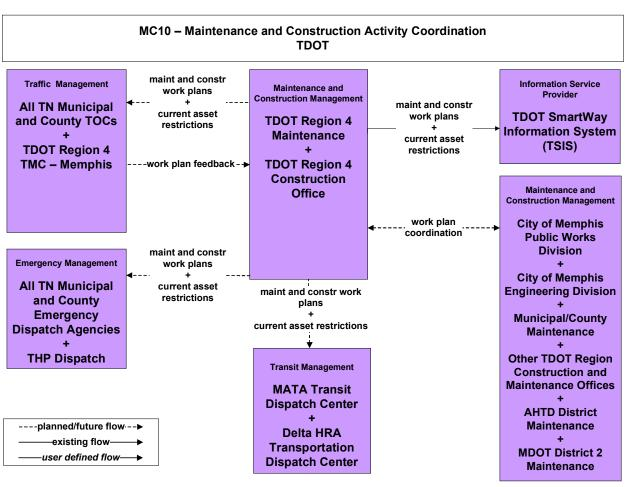
MC08 – Work Zone Management MDOT District 2 Maintenance



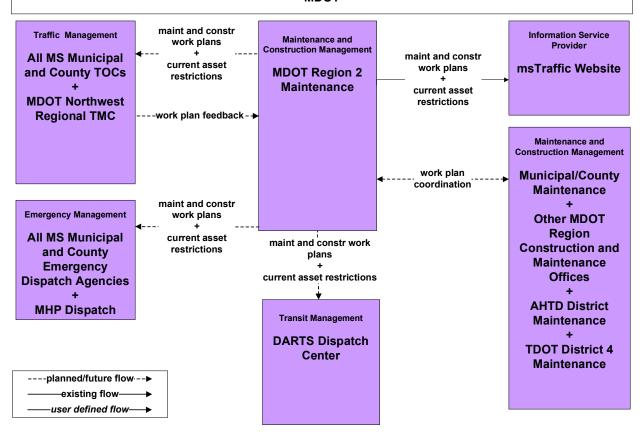


MC08 – Work Zone Management Municipal/County

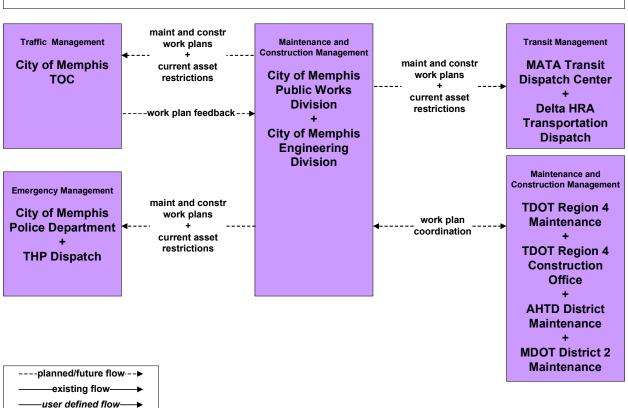




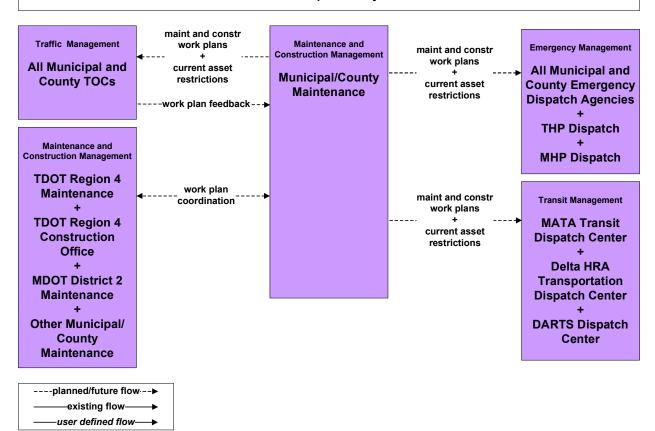
MC10 – Maintenance and Construction Activity Coordination MDOT



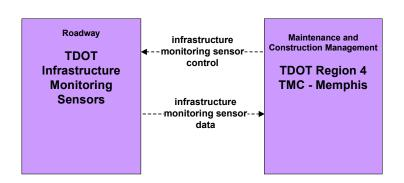




MC10 – Maintenance and Construction Activity Coordination Municipal/County



MC12 – Infrastructure Monitoring TDOT

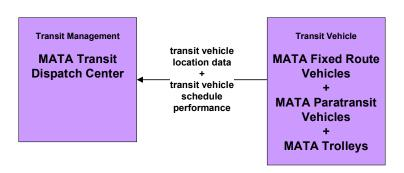


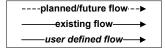
Note: Infrastructure monitoring data is transmitted from the TMC to the University of Memphis Center for Earthquake Research and

Information.

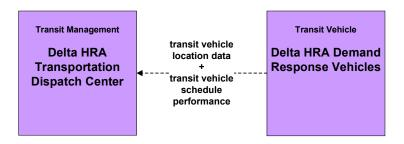
Advanced Public Transportation Systems

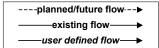
APTS01 – Transit Vehicle Tracking Memphis Area Transit Authority



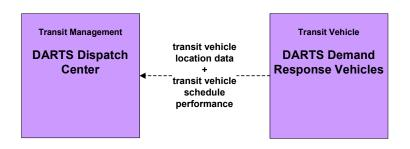


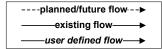
APTS01 – Transit Vehicle Tracking Delta HRA Transportation



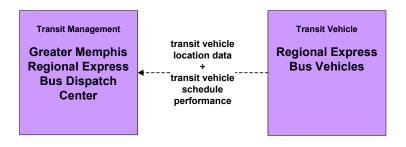


APTS01 – Transit Vehicle Tracking DARTS



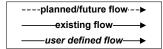


APTS01 – Transit Vehicle Tracking Greater Memphis Regional Express Bus System

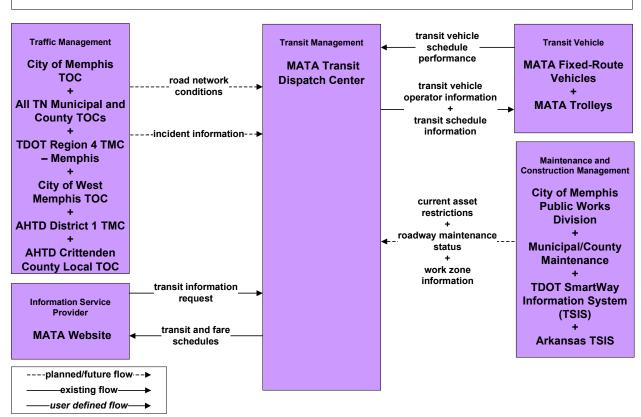


Note.

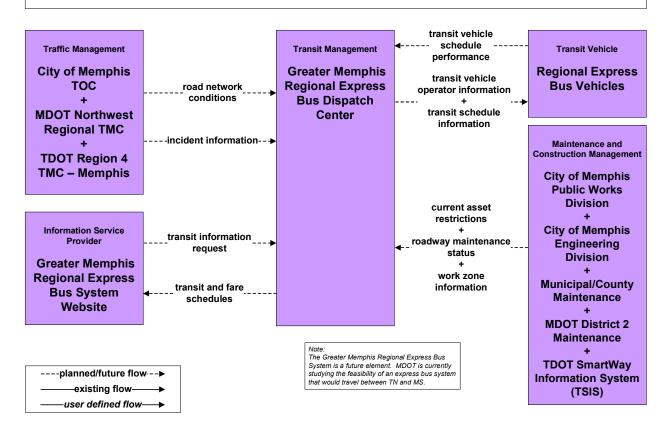
The Greater Memphis Regional Express Bus System is a future element. MDOT is currently studying the feasibility of an express bus system that would travel between TN and MS.



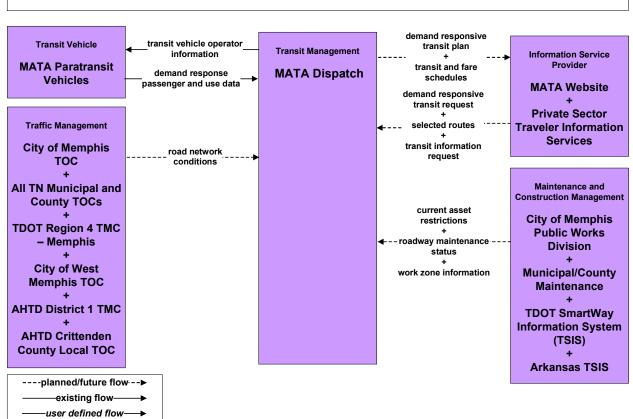
APTS02 – Transit Fixed-Route Operations Memphis Area Transit Authority



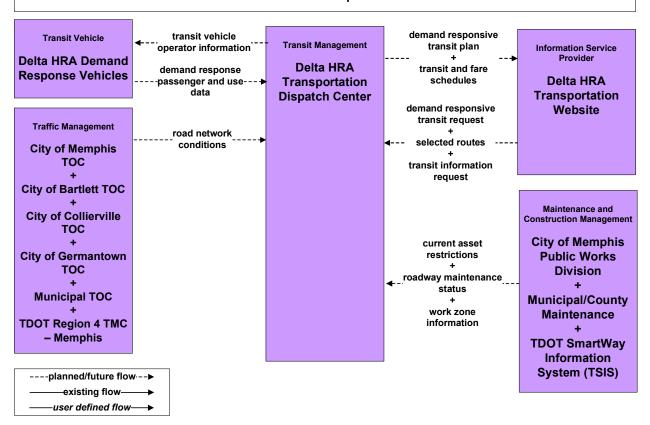
APTS02 – Transit Fixed-Route Operations Greater Memphis Regional Express Bus System



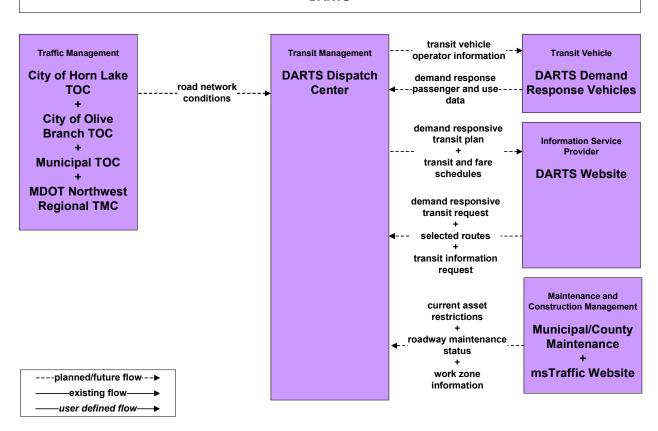




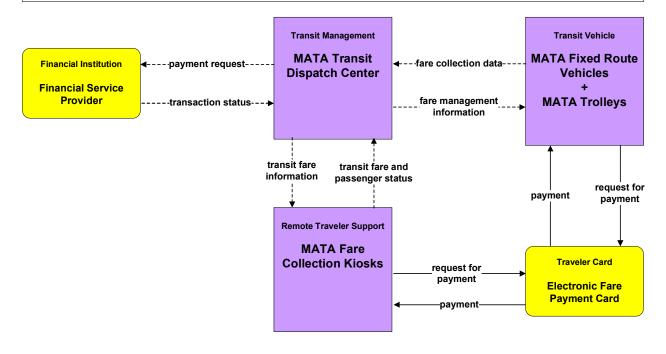
APTS03 – Demand Response Transit Operations Delta HRA Transportation

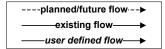


APTS03 – Demand Response Transit Operations DARTS

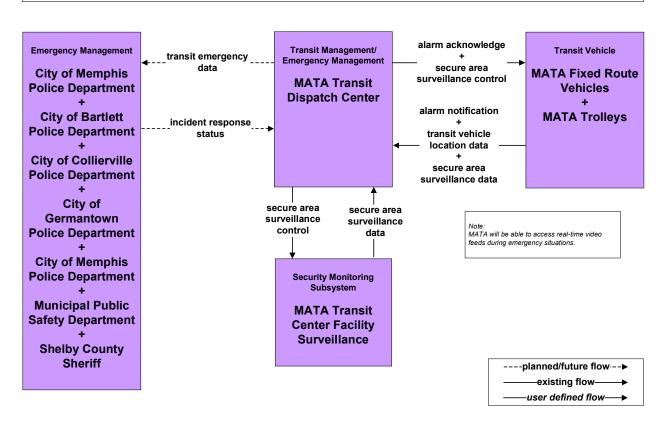


APTS04 – Transit Fare Collection Management Memphis Area Transit Authority

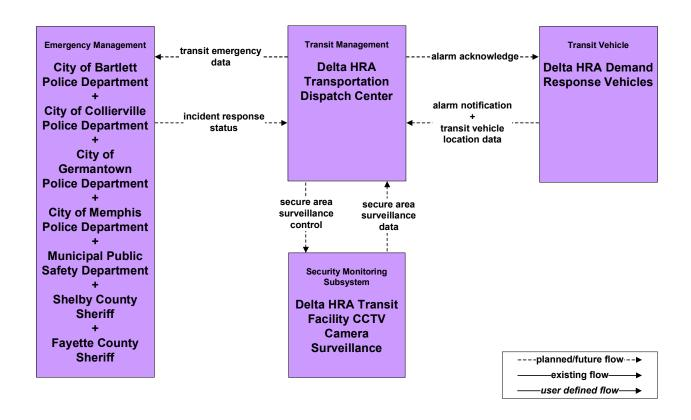




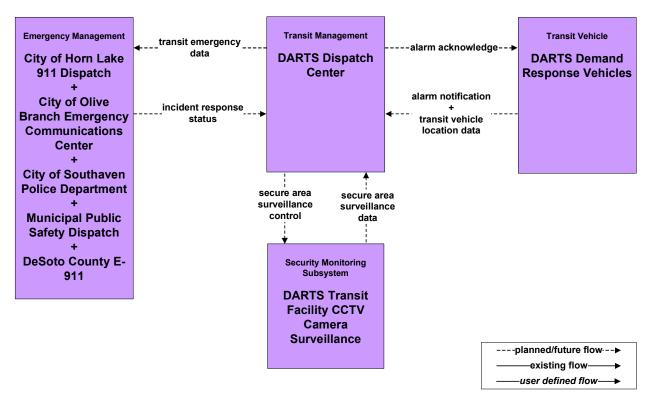
APTS05 – Transit Security Memphis Area Transit Authority



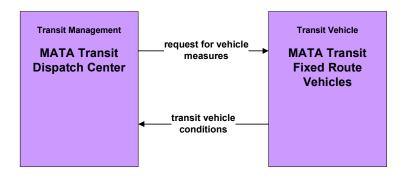
APTS05 - Transit Security Delta HRA Transportation



APTS05 – Transit Security DARTS

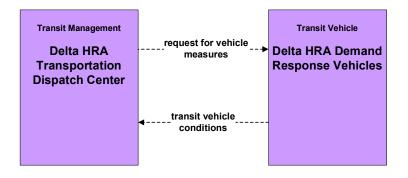


APTS06 – Transit Fleet Management Memphis Area Transit Authority



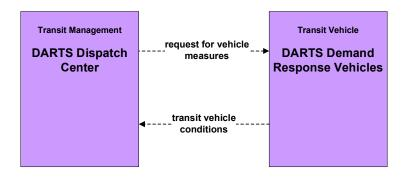
----planned/future flow--->
----existing flow--->
----user defined flow--->

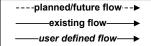
APTS06 – Transit Fleet Management Delta HRA Transportation



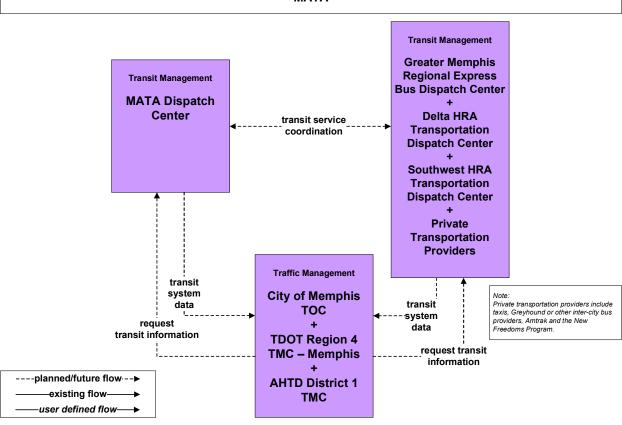
----planned/future flow---▶
——existing flow---user defined flow----

APTS06 – Transit Fleet Management DARTS

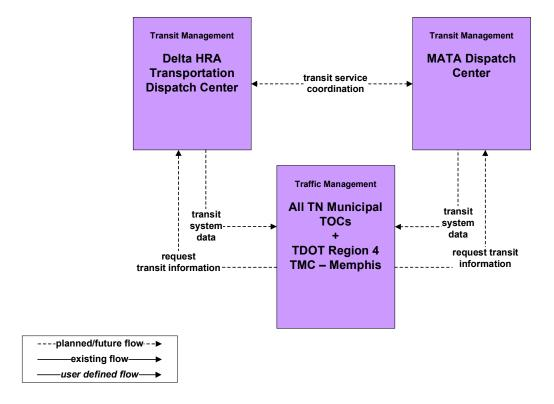




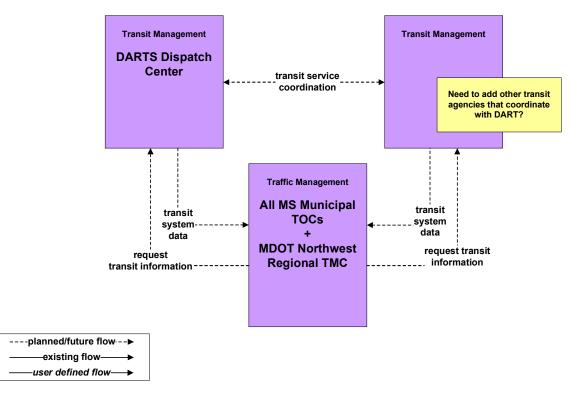
APTS07 – Multi-Modal Coordination MATA



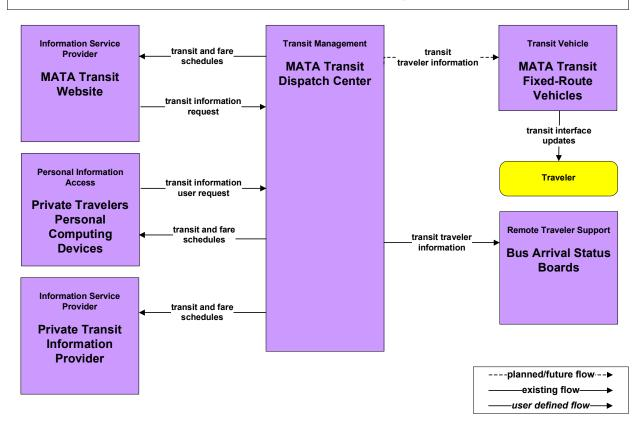
APTS07 - Multi-Modal Coordination Delta HRA Transportation



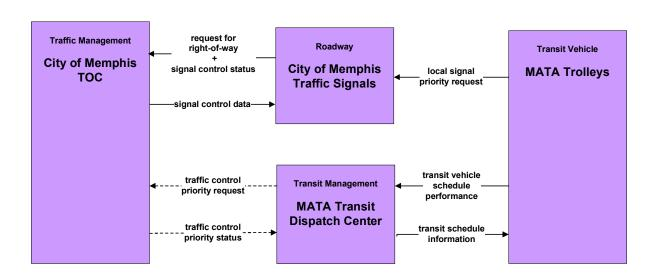
APTS07 – Multi-Modal Coordination DARTS




APTS08 – Transit Traveler Information Memphis Area Transit Authority

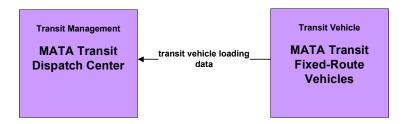


APTS9 – Transit Signal Priority Memphis Area Transit Authority





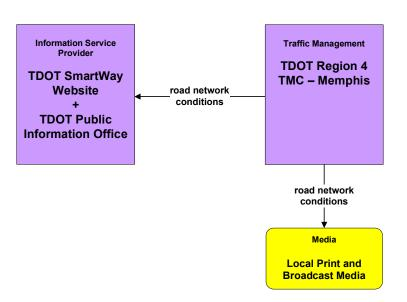
APTS10 – Transit Passenger Counting Memphis Area Transit Authority



----planned/future flow--->
existing flow--->
----user defined flow--->

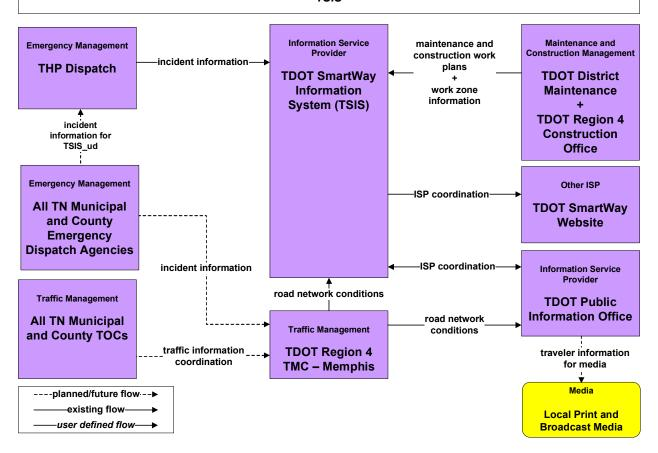
Advanced Traveler Information System

ATIS01 – Broadcast Traveler Information TDOT Region 4 TMC – Memphis

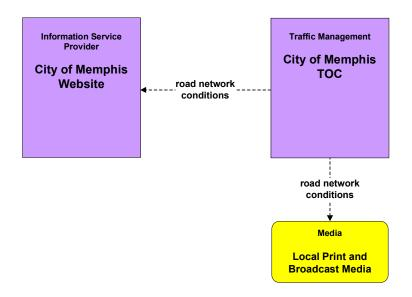


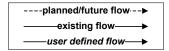


ATIS01 – Broadcast Traveler Information TSIS

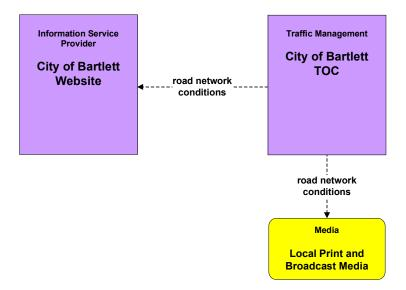


ATIS01 – Broadcast Traveler Information City of Memphis



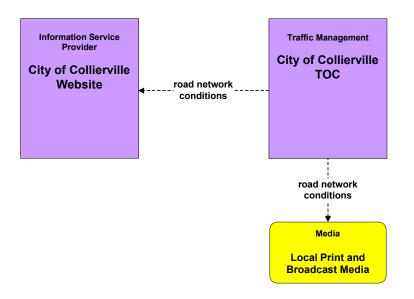


ATIS01 – Broadcast Traveler Information City of Bartlett



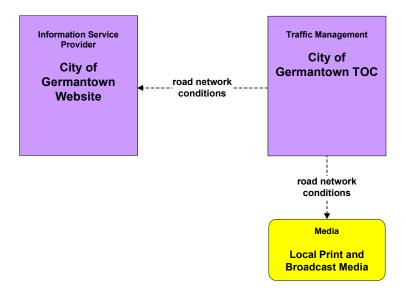
----planned/future flow---▶
——existing flow---—user defined flow----

ATIS01 – Broadcast Traveler Information City of Collierville



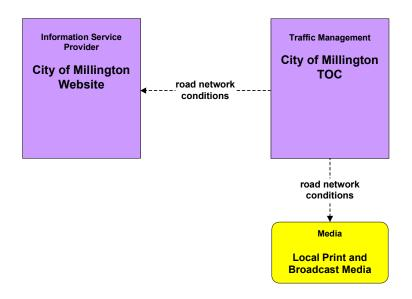
----planned/future flow---▶
——existing flow——▶
——user defined flow——▶

ATIS01 – Broadcast Traveler Information City of Germantown



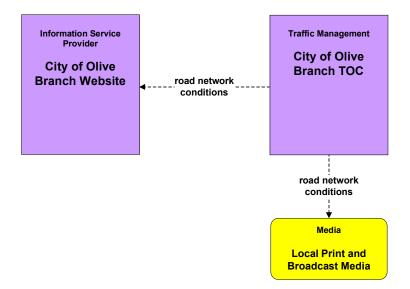
----planned/future flow---▶
——existing flow——▶
——user defined flow——▶

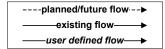
ATIS01 – Broadcast Traveler Information City of Millington



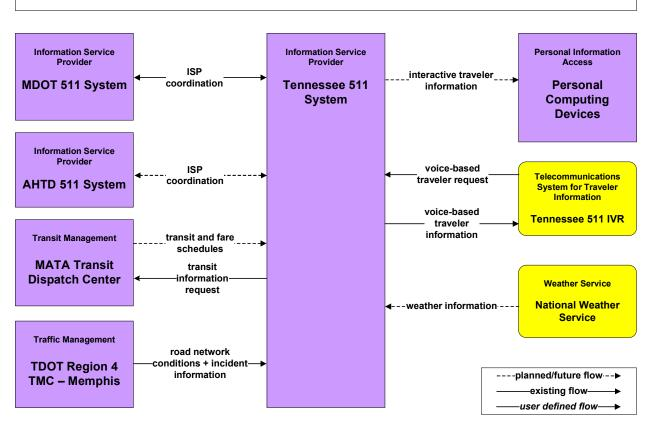
----planned/future flow---▶
——existing flow——▶
——user defined flow——▶

ATIS01 – Broadcast Traveler Information City of Olive Branch



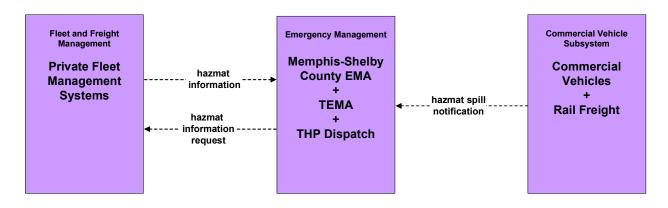



ATIS02 – Interactive Traveler Information Tennessee 511



Commercial Vehicle Operations

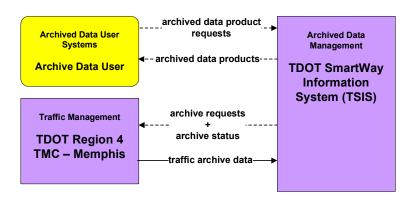






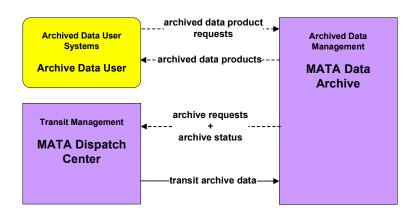
Archived Data

AD1 – ITS Data Mart TSIS

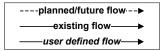


AD1 - ITS Data Mart **TITAN Archived Data** Management archived data product **Archived Data User** requests **TITAN Database** Systems At this time electronic crash reporting from using MDTS is a limited deployment in the City of Memphis. --archived data products---**Archive Data User** archive requests **Emergency Management Emergency Vehicle** archive status -incident status→ **City of Memphis City of Memphis Police Department Police Vehicles** emergency archive data archive requests **Emergency Vehicle Emergency Management** --incident status-> archive status All Municipal and All Municipal and **County Public Safety County Emergency** emergency archive **Vehicles Dispatch Agencies** data ----planned/future flow---▶ Only reportable crashes are sent to the TITAN database. existing flowuser defined flow-

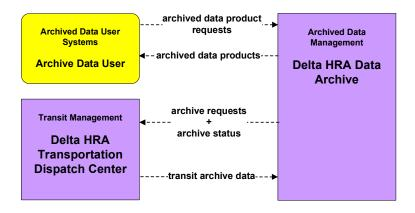




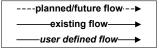
Data archive used by the National Transit Database, FTA, and TDOT Office of Public Transportation.



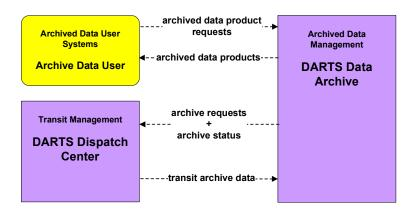
AD1 - ITS Data Mart **Delta HRA Transportation**




Data archive used by the National Transit Database, FTA, and TDOT Office of Public Transportation.



AD1 - ITS Data Mart **DARTS**



Note: Data archive used by the National Transit Database, FTA, and MDOT



AD2 – ITS Data Warehouse Memphis MPO

